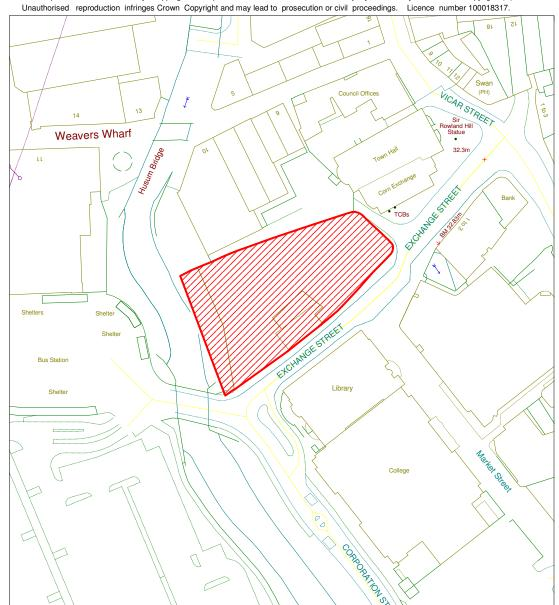
# 08/0963/0964/0965

Date:- 26 May 2009 OS sheet:- SO8376NW Scale:- 1:1000
Based upon the Ordnance Survey mapping with the permission of the Controller of Her Majesty's Stationery Office Crown copyright (C).





PLANNING AND REGULATORY SERVICES DIRECTORATE Brintons Ltd.
Exchange Street
Kidderminster



# 09/0066

Date:- 26 May 2009 OS sheet:- SO8278SE Scale:- 1:2500
Based upon the Ordnance Survey mapping with the permission of the Controller of Her Majesty's Stationery Office Crown copyright (C).

Unauthorised reproduction infringes Crown Copyright and may lead to prosecution or civil proceedings. Licence number 100018317.

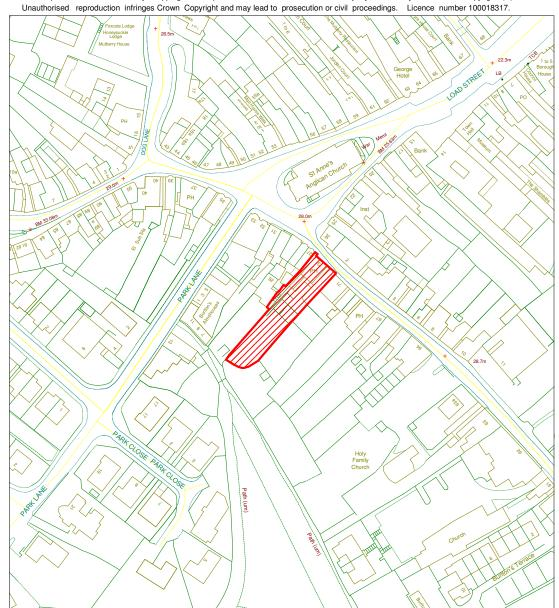


PLANNING AND REGULATORY SERVICES DIRECTORATE Land off Puxton Drive Kidderminster DY11 5HY



# 09/0230/0231

Date:- 26 May 2009 OS sheet:- SO7875SE Scale:- 1:1250
Based upon the Ordnance Survey mapping with the permission of the Controller of Her Majesty's Stationery Office Crown copyright (C).



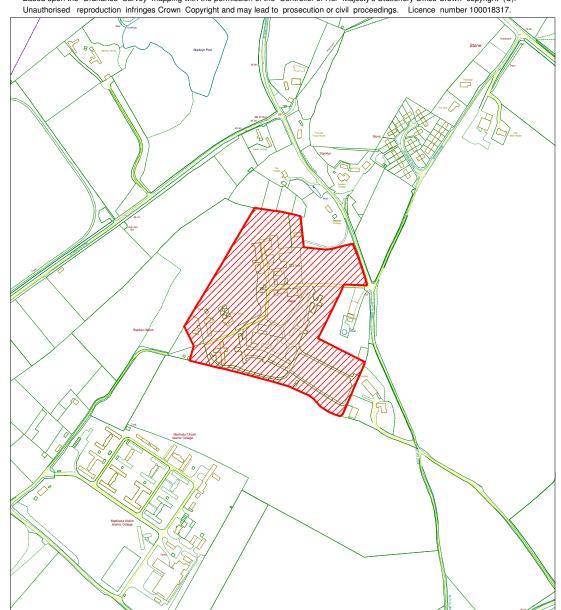


PLANNING AND REGULATORY SERVICES DIRECTORATE
Talbot Inn
73 High Street
Bewdley
DY12 2DJ



09/0247

Date:- 26 May 2009 OS sheet:- SO8574 Scale:- 1:5000
Based upon the Ordnance Survey mapping with the permission of the Controller of Her Majesty's Stationery Office Crown copyright (C).

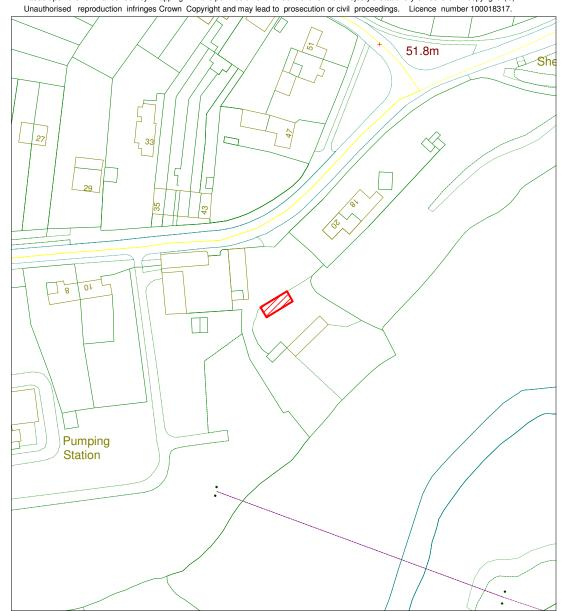




PLANNING AND REGULATORY SERVICES DIRECTORATE Former Depot
Butts Lane
Stone
DY10 4BL

09/0297

Date:- 26 May 2009 OS sheet:- SO8480NE Scale:- 1:1000
Based upon the Ordnance Survey mapping with the permission of the Controller of Her Majesty's Stationery Office Crown copyright (C).





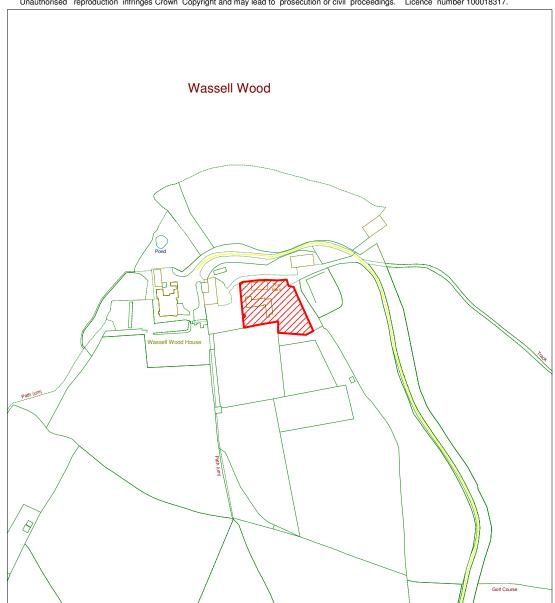
PLANNING AND REGULATORY SERVICES DIRECTORATE
Blue Ball Business Centre
Caunsall Road
Caunsall
DY11 5YB

IN 32556

09/0298

 Date:- 26 May 2009
 OS sheet:- SO7977SE
 Scale:- 1:2500

Based upon the Ordnance Survey mapping with the permission of the Controller of Her Majesty's Stationery Office Crown copyright (C). Unauthorised reproduction infringes Crown Copyright and may lead to prosecution or civil proceedings. Licence number 100018317.





PLANNING AND REGULATORY SERVICES DIRECTORATE Wassellwood Barn Habberley Road Bewdley DY12 1LD



09/0314

Date:- 26 May 2009 OS sheet:- SO8480SE Scale:- 1:1250
Based upon the Ordnance Survey mapping with the permission of the Controller of Her Majesty's Stationery Office Crown copyright (C).

Unauthorised reproduction infringes Crown Copyright and may lead to prosecution or civil proceedings. Licence number 100018317. Gaymore Farm El Sub Sta Track LB



PLANNING AND REGULATORY SERVICES DIRECTORATE Land off Eleanor Harrison Drive Cookley DY10 3TY

