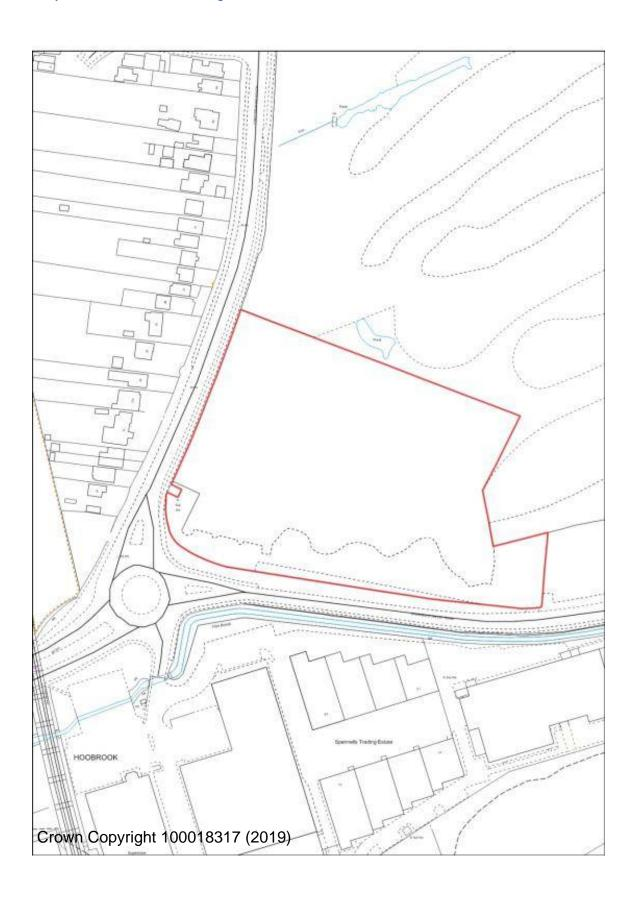
Site plans for Kidderminster Town Allocations

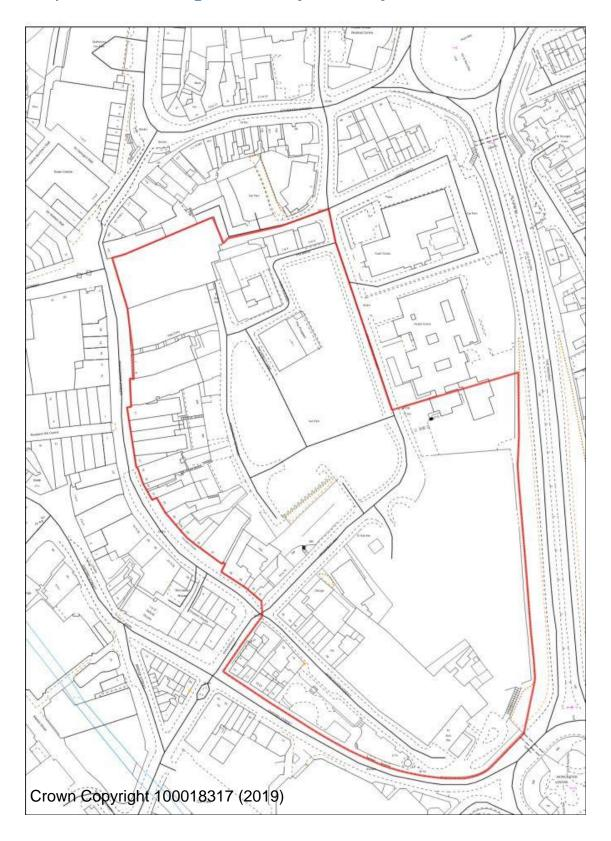
AS/3 Chester Road South Service Station



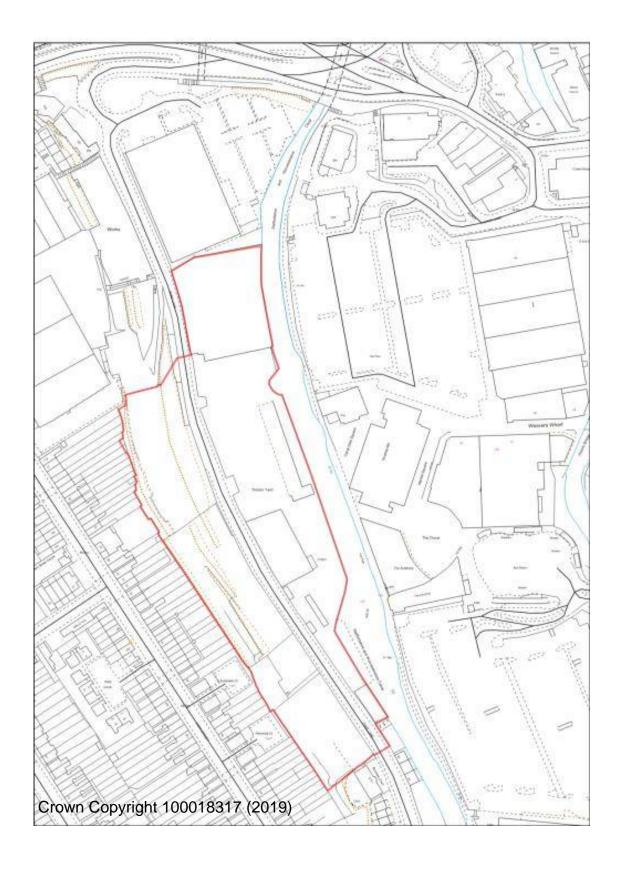
AS/5 Former Victoria Sports Ground



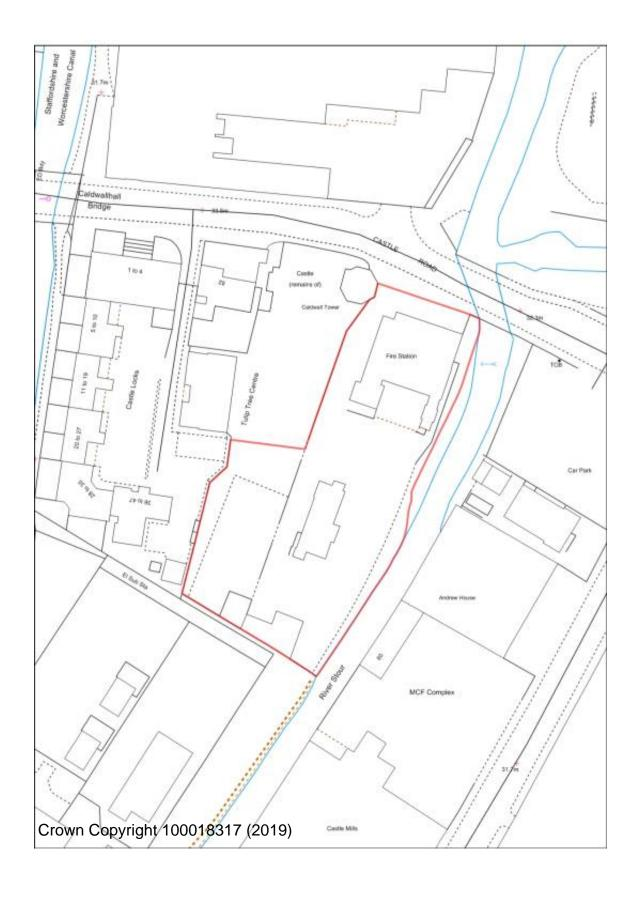
BHS/2 Land at Bromsgrove Street (Lionfields)



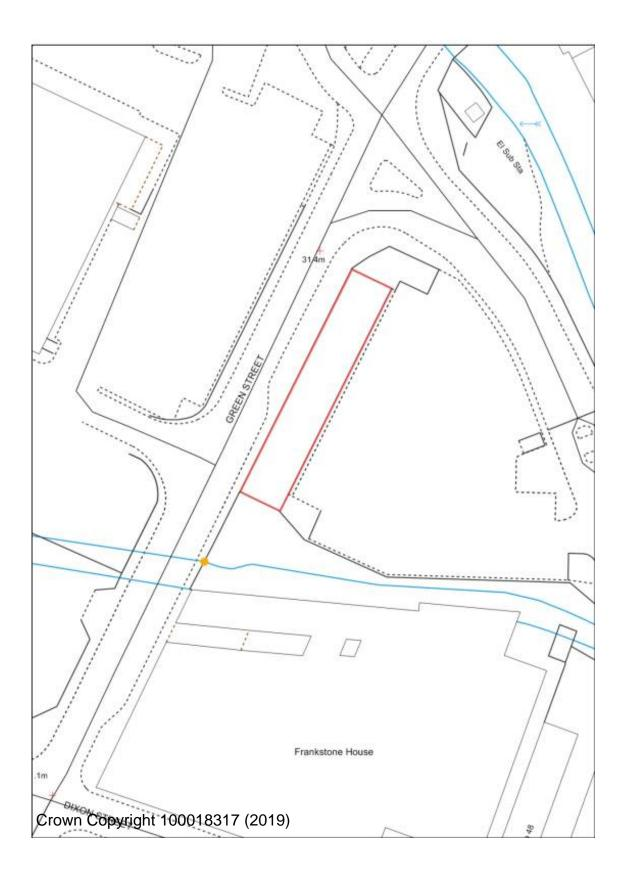
BHS/16 Timber Yard Park Lane



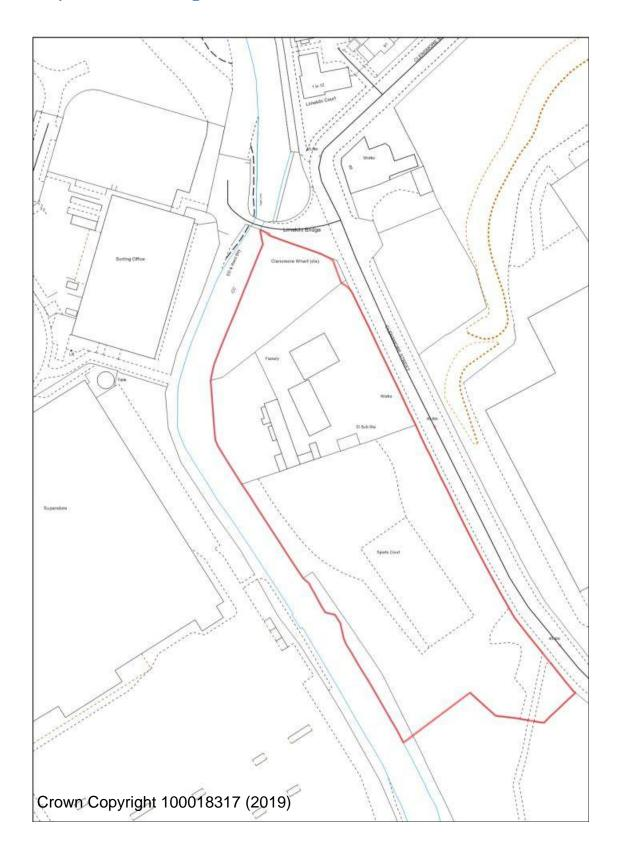
BHS/38 Kidderminster Fire Station



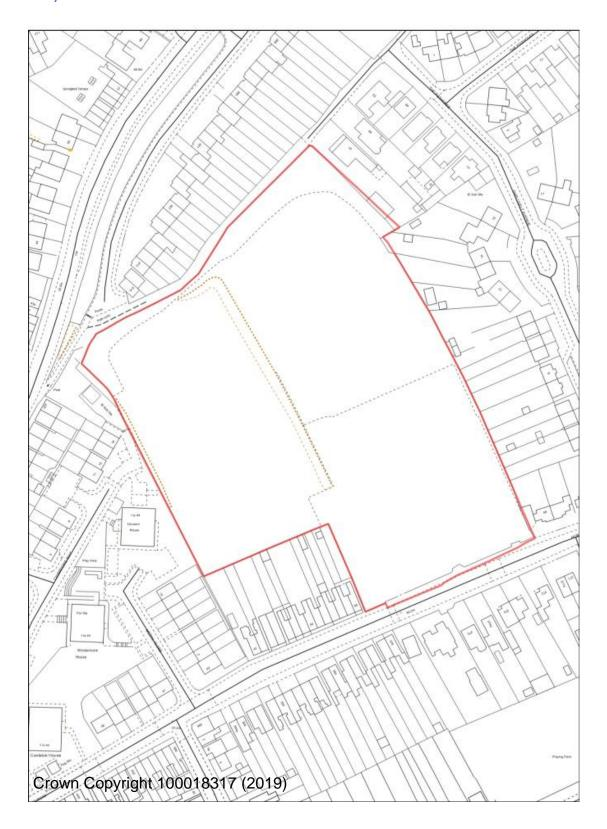
BHS/39 Boucher Building Green Street



BW/2 Limekiln Bridge, Clensmore Street



BW/3 Sladen School



FPH/15 Severn Grove Shops Rifle Range



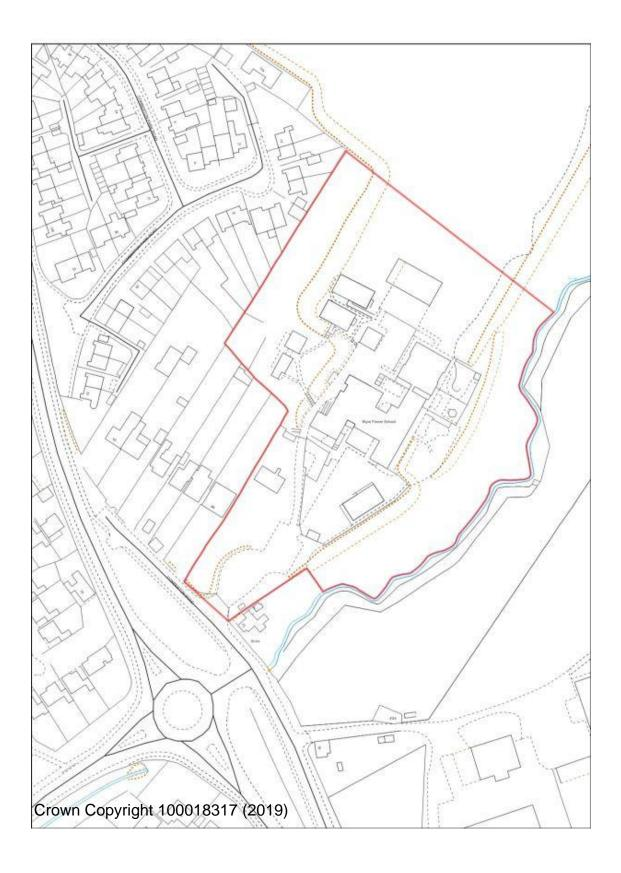
FPH/18 Naylor's Field Sutton Park Rise



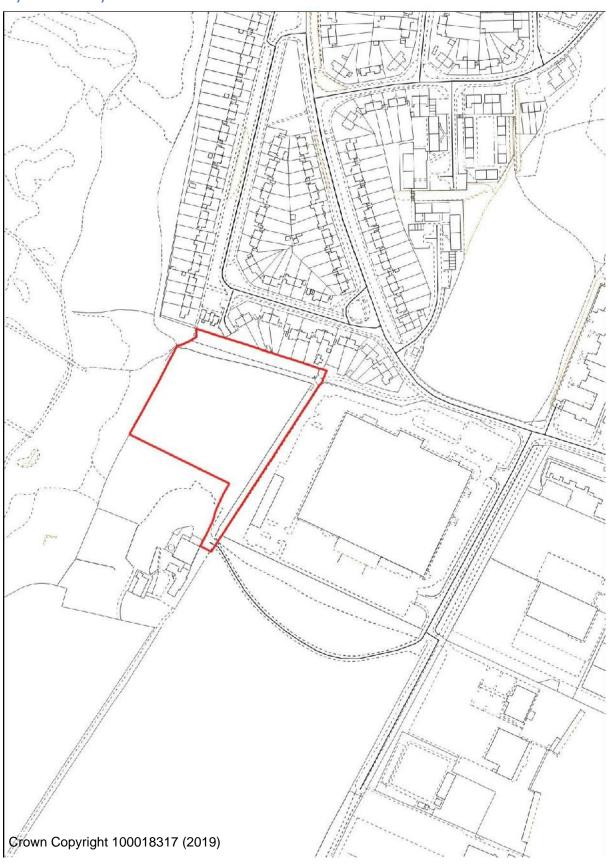
FPH/19 164/5 Sutton Park Road



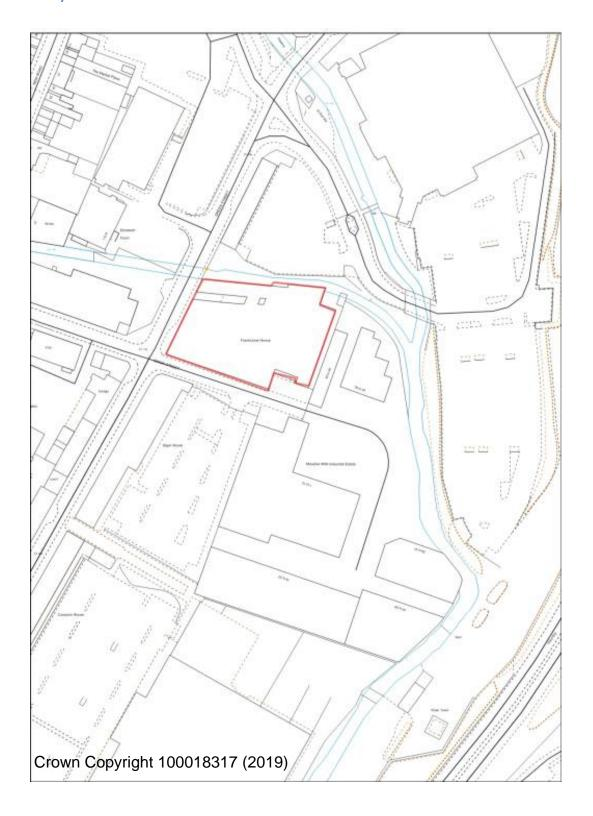
OC/11 Stourminster School site



LI/10 Land r/o Zortech Avenue



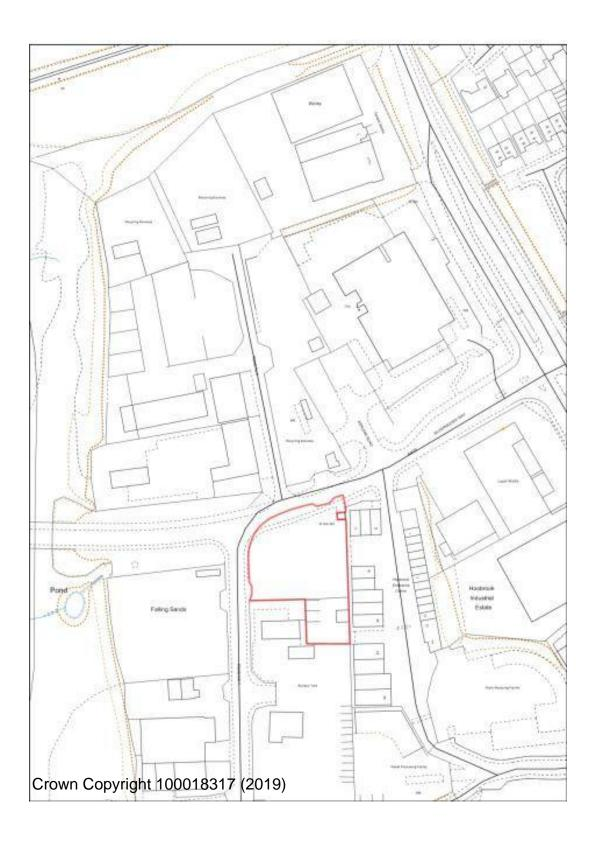
BHS/10 Frank Stone Green Street



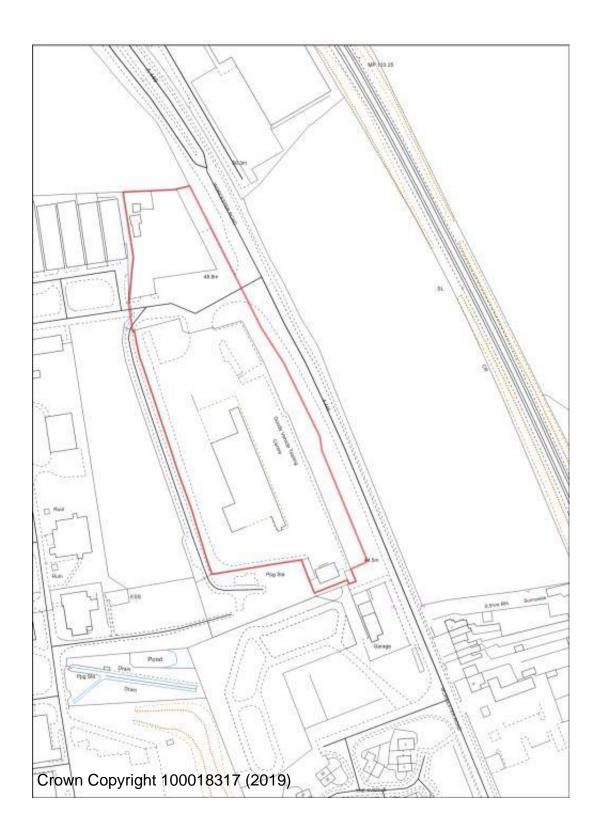
FPH/27 Land adjacent Easter Park Worcester Road



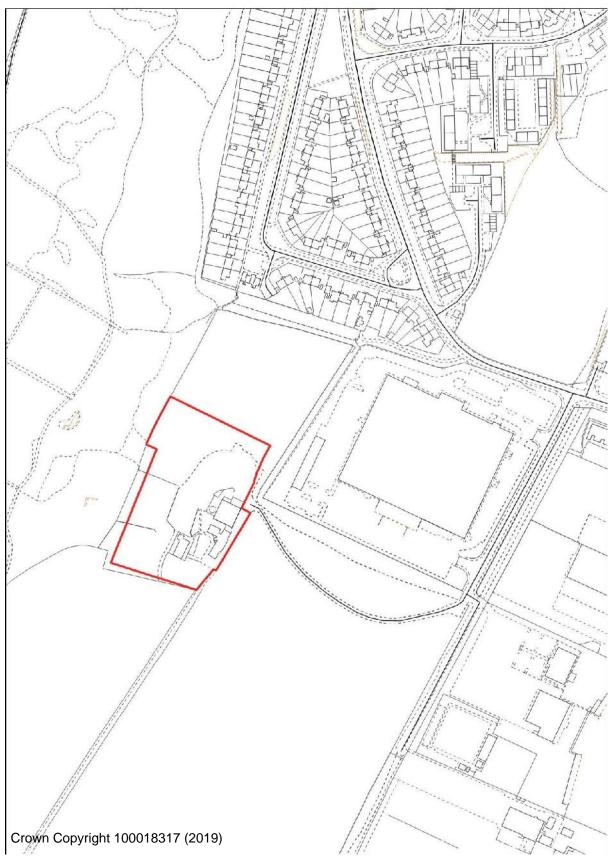
FPH/28 Land at Hoobrook



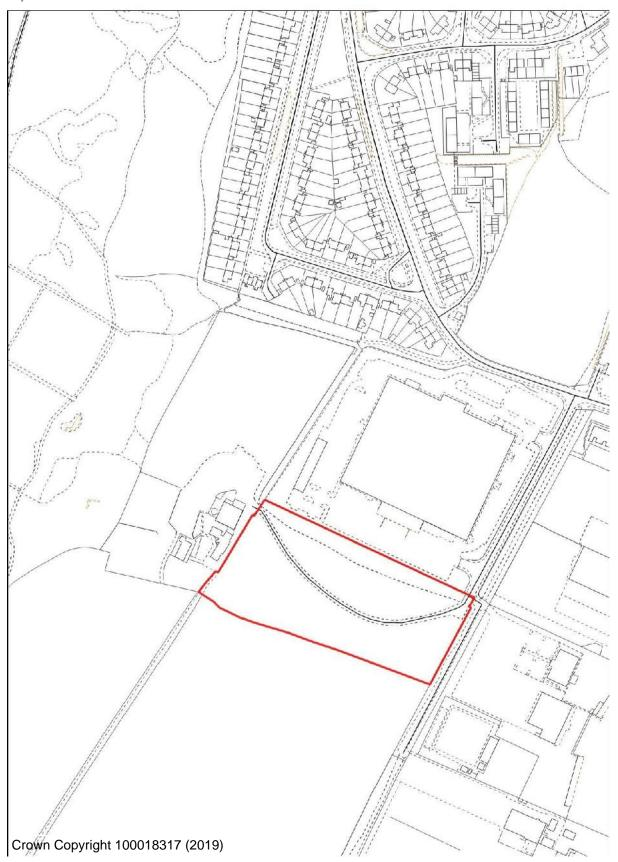
FPH/29 VOSA Worcester Road



LI/12 Former Burlish Golf Course Clubhouse



LI/13 Land Off Zortech Avenue



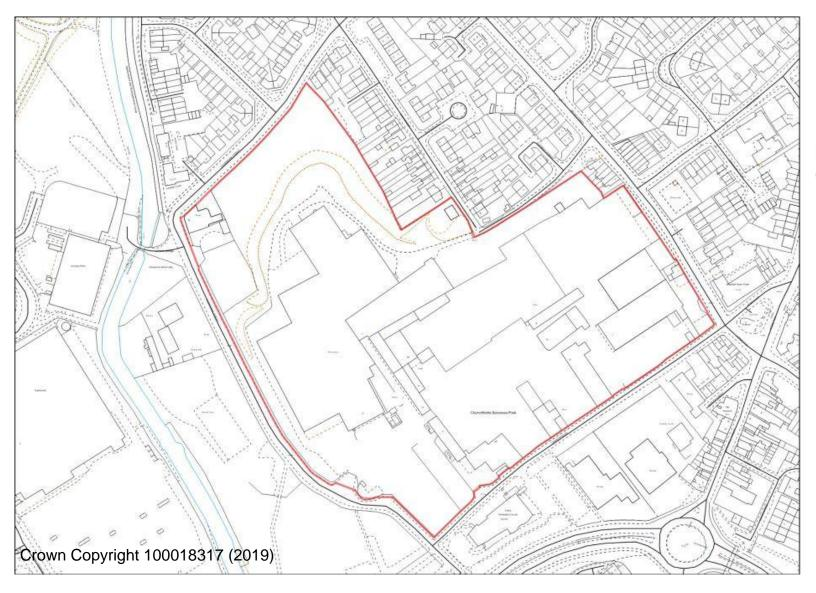
Kidderminster Site Allocations



AS/6 Lea Street School



AS/20 Land North of Bernie Crossland Walk



BW/1 Churchfields

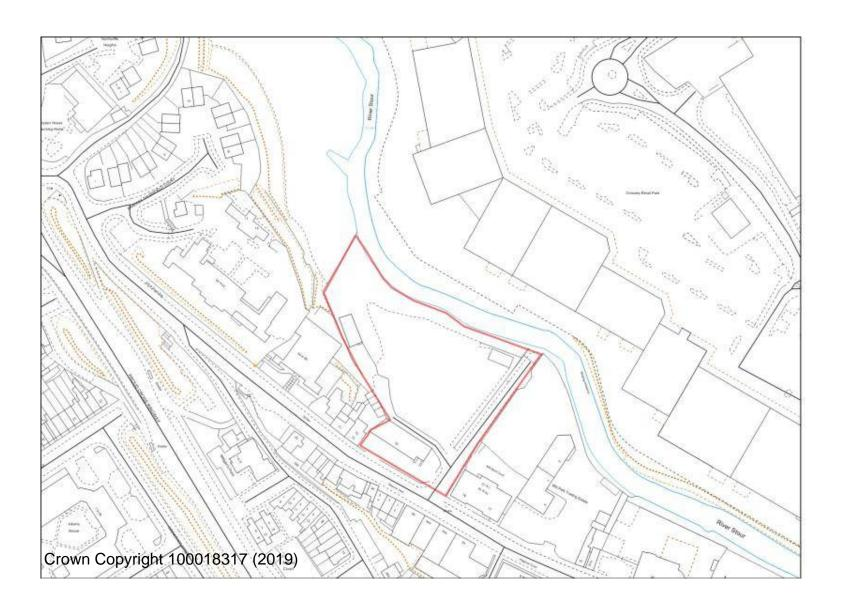
BW/4 Stourbridge Road ADR



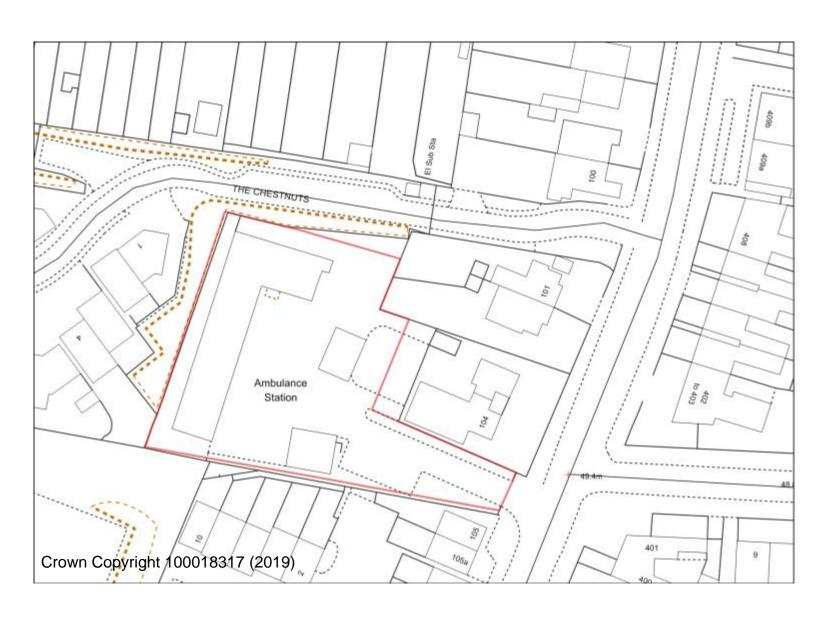


Housing allocation Green Gap allocation

FHN/11 BT Building Mill Street



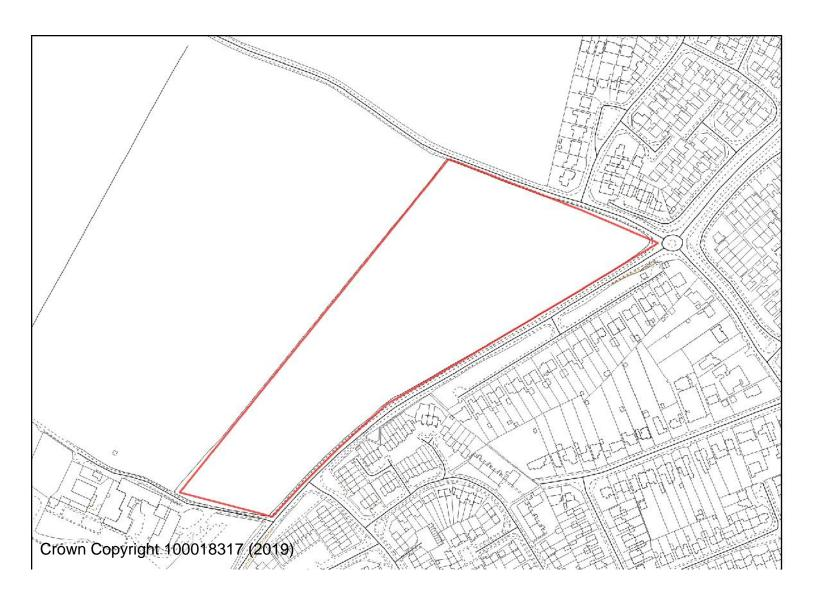
FPH/5 Kidderminster Ambulance Station



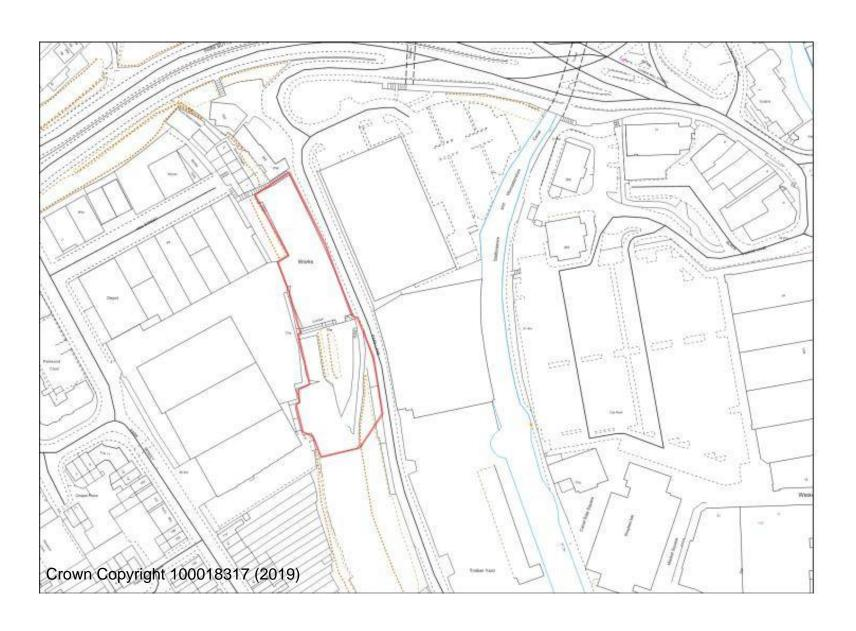
WFR/WC/18 Sion Hill School site



WA/KF/3 Land at Low Habberley

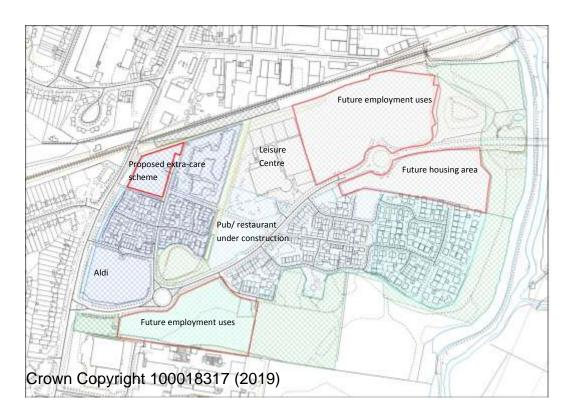


BHS/17 Rock Works



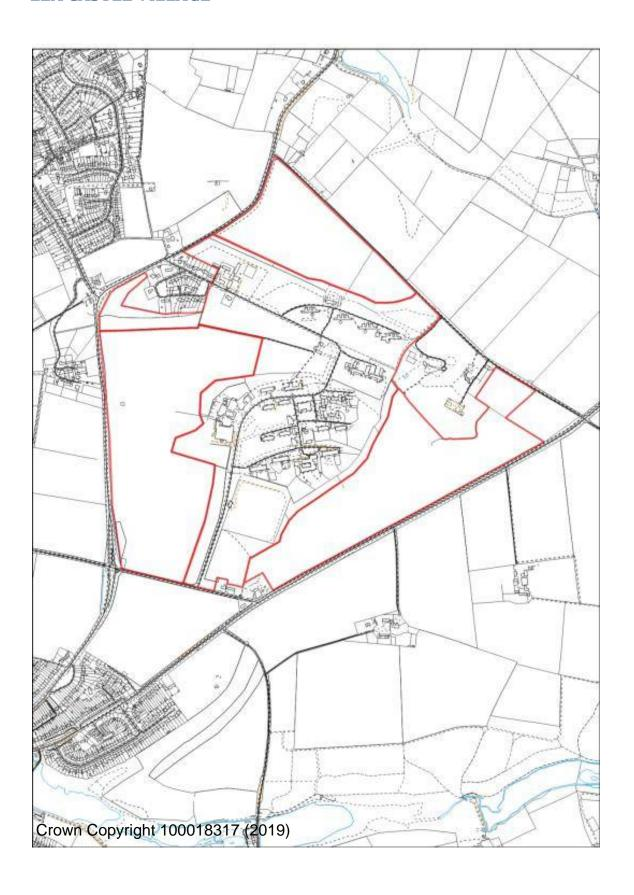
FPH/8 SDF Stourport Road



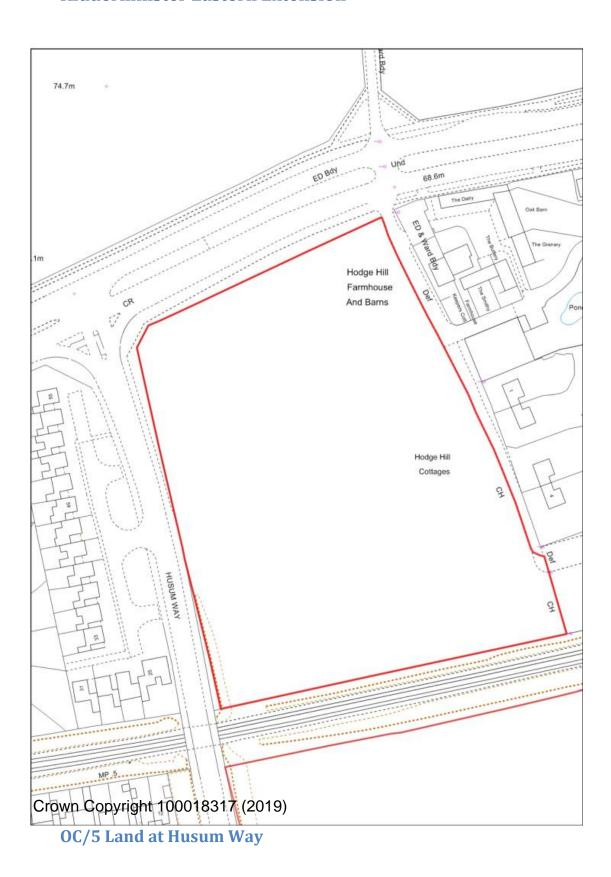


Silverwoods (Former British Sugar Site)

LEA CASTLE VILLAGE

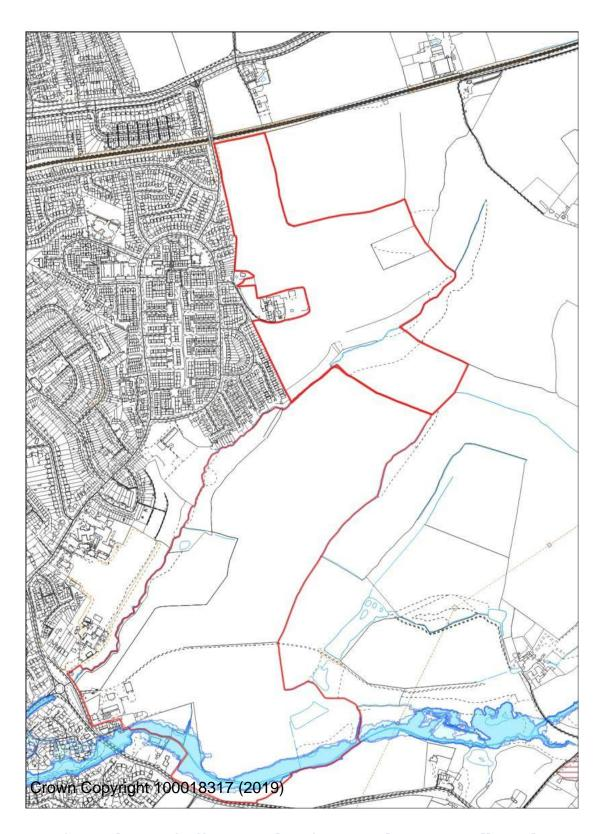


Kidderminster Eastern Extension





OC/12 Comberton Lodge Nursery



OC/6 Land east of Offmore and OC/13N Land at Stone Hill North

Stourport Allocations



AKR/14 Land at Pearl Lane

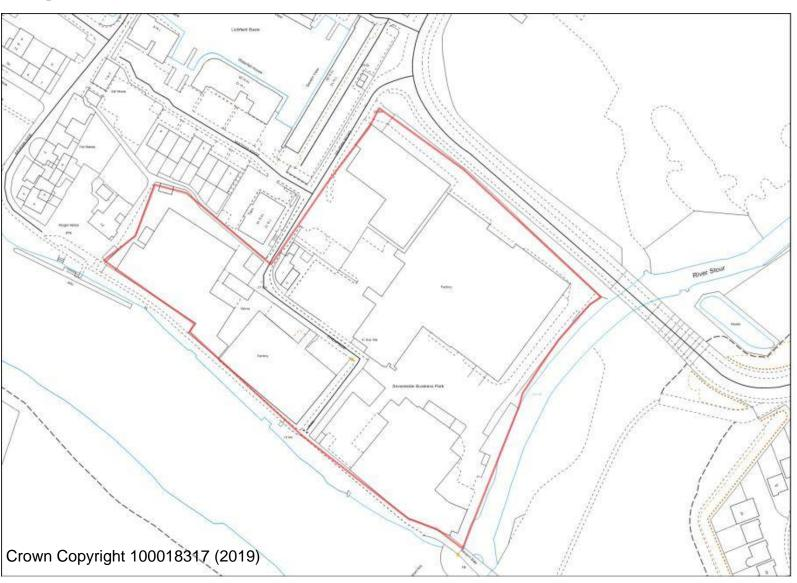


MI/18 Land North of Wilden Industrial Estate

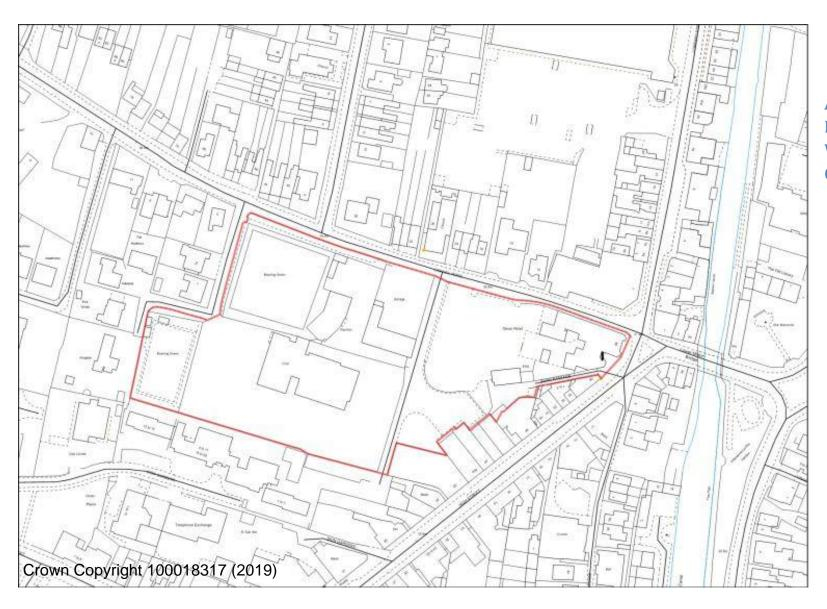


MI/33 Wilden Industrial Estate

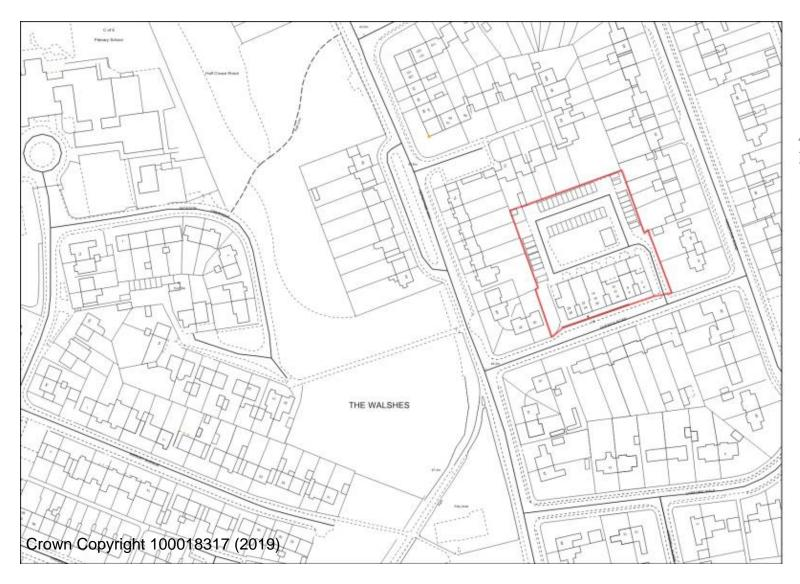
Stourport Site Allocations



AKR/2 Cheapside



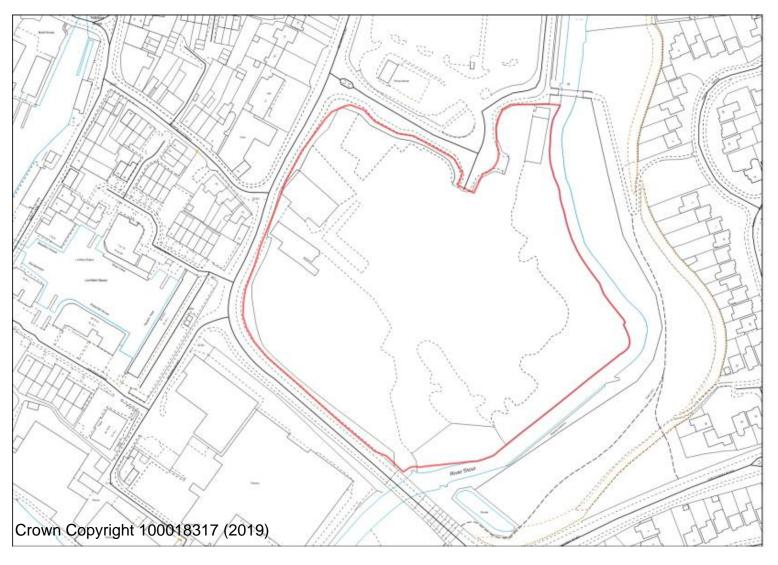
AKR/7 Swan Hotel & Working Men's Club



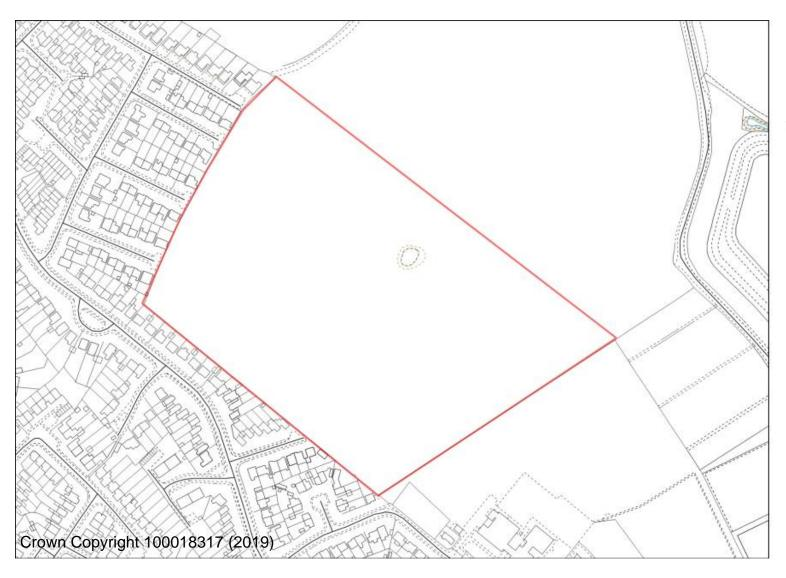
AKR/10 Queens Road Shops



AKR/18 Yew Tree Walk



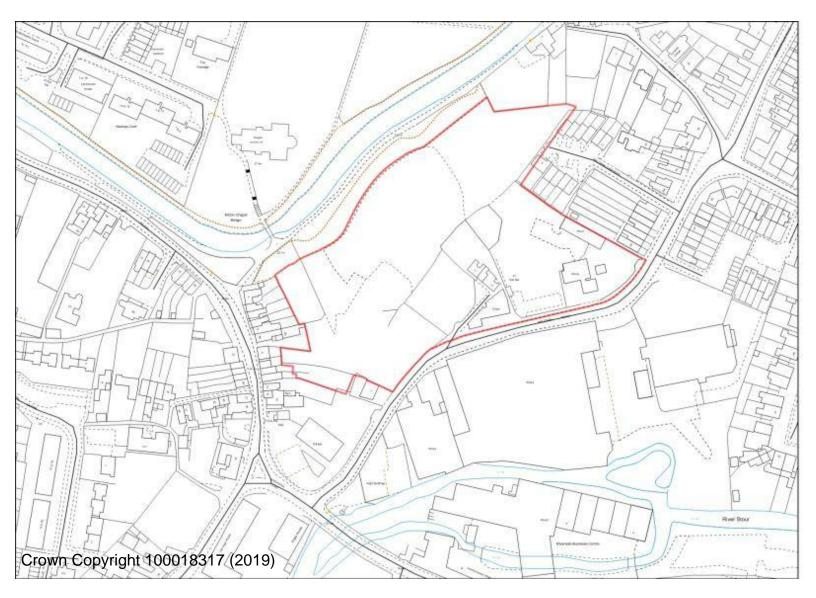
AKR/20 Former Carpets of Worth



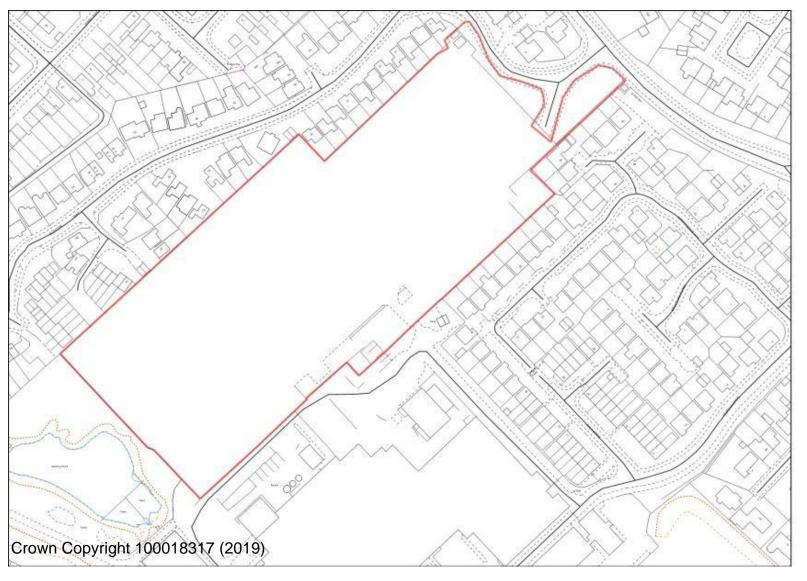
LI/11 Land west of former school site Coniston Crescent



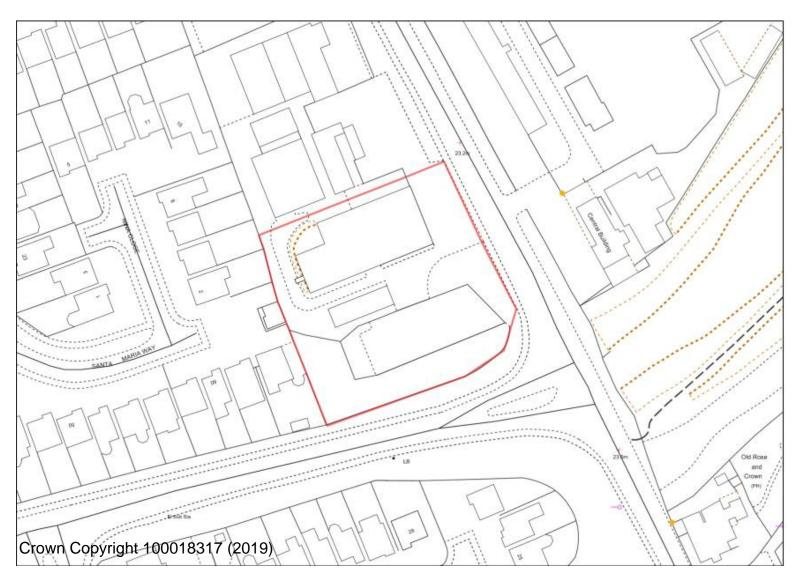
MI/1 County Buildings



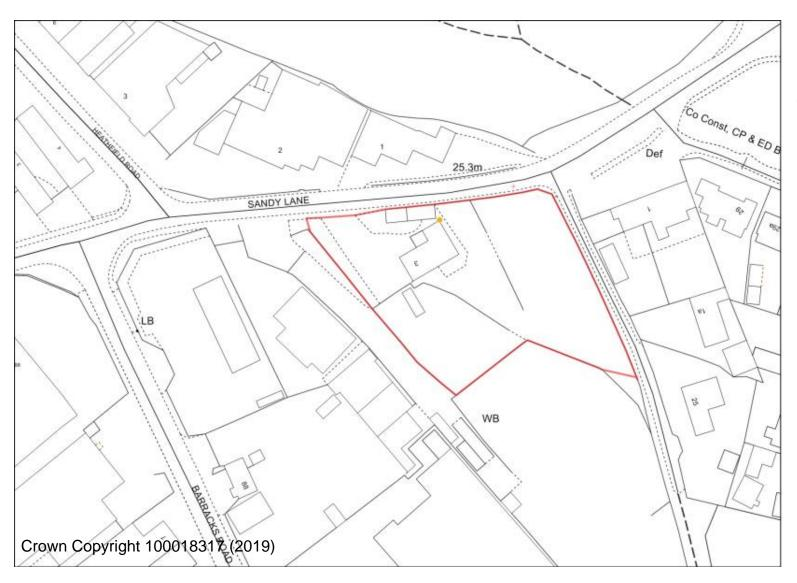
MI/5 Baldwin Road



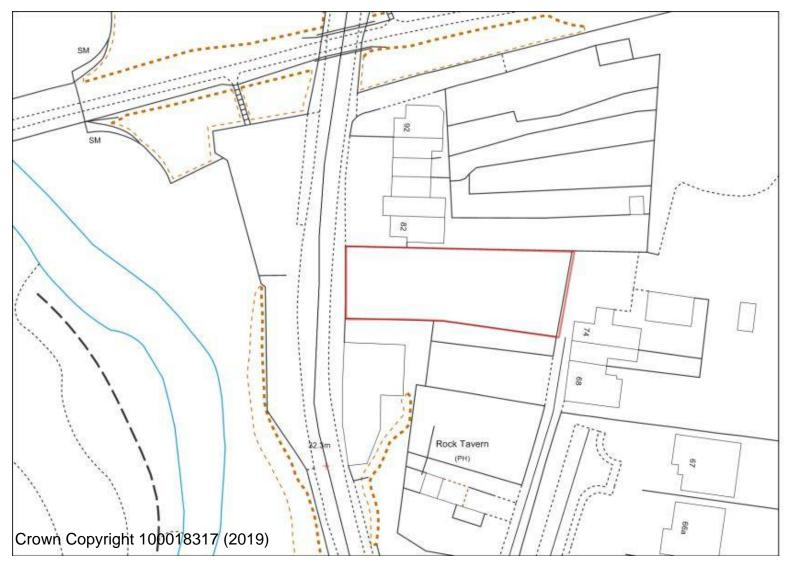
MI/6 Steatite Way



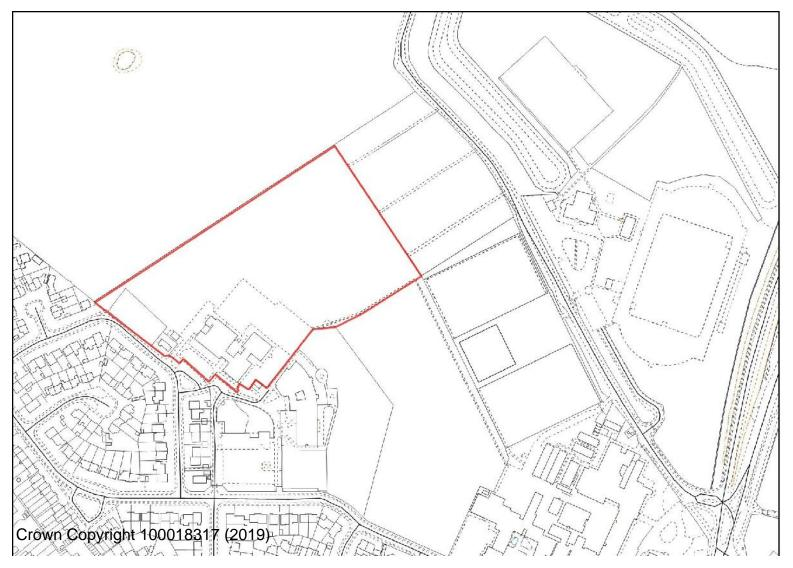
MI/7 Worcester Road Car sales (southern part)



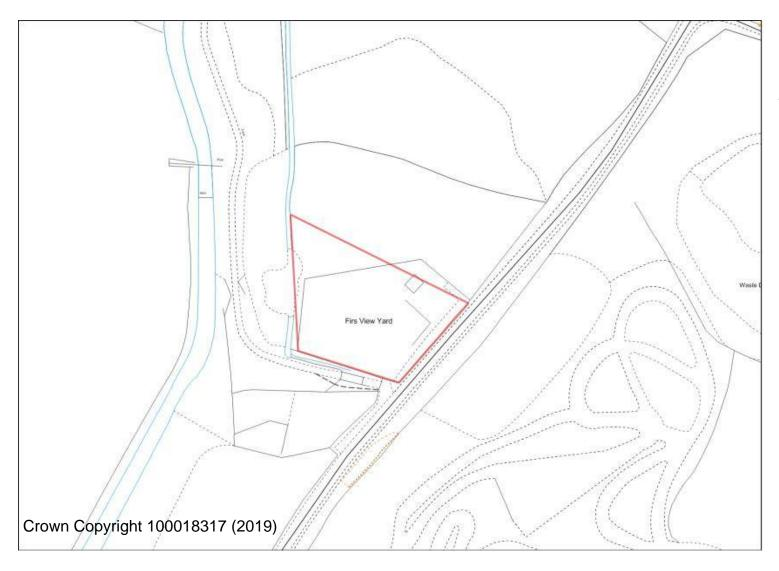
MI/11 Land at 3
Sandy Lane Titton



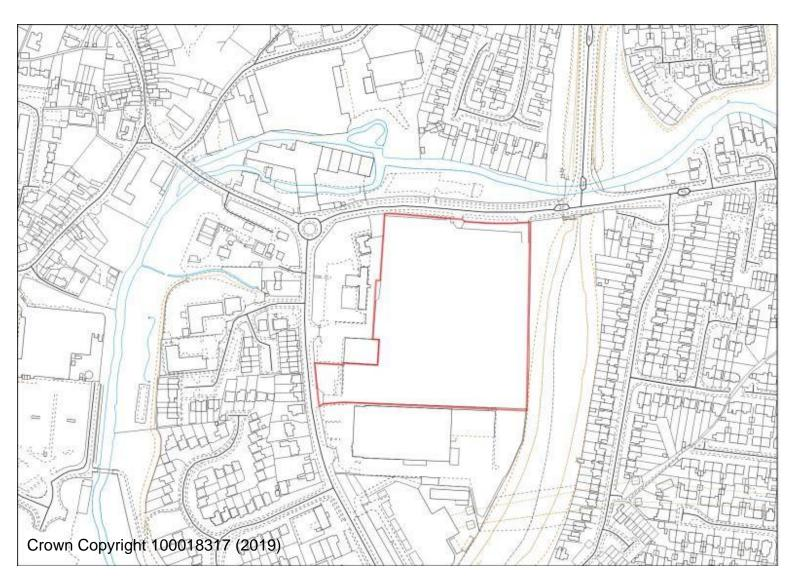
MI/24 adj. Rock Tavern Wilden Lane



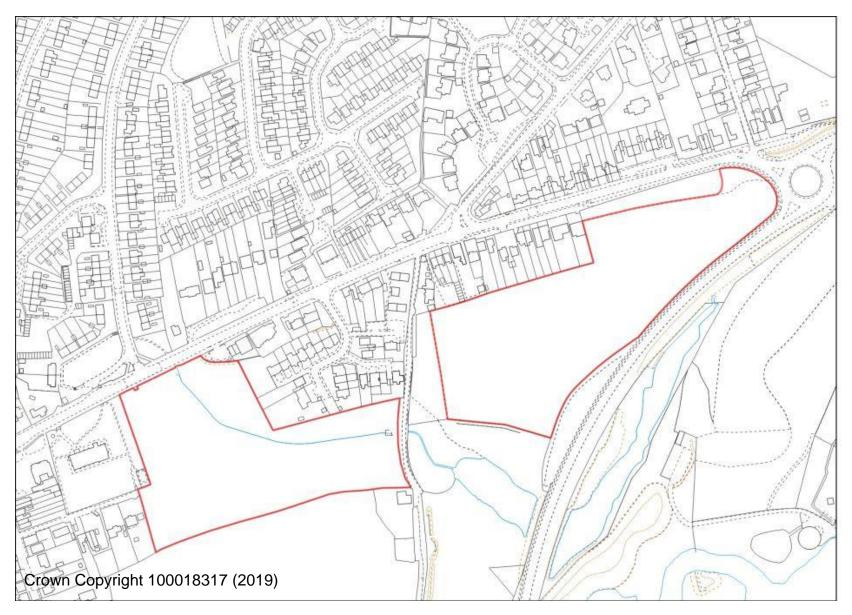
MI/38 School Site Coniston Crescent



MI/36 Firs Yard Wilden Lane

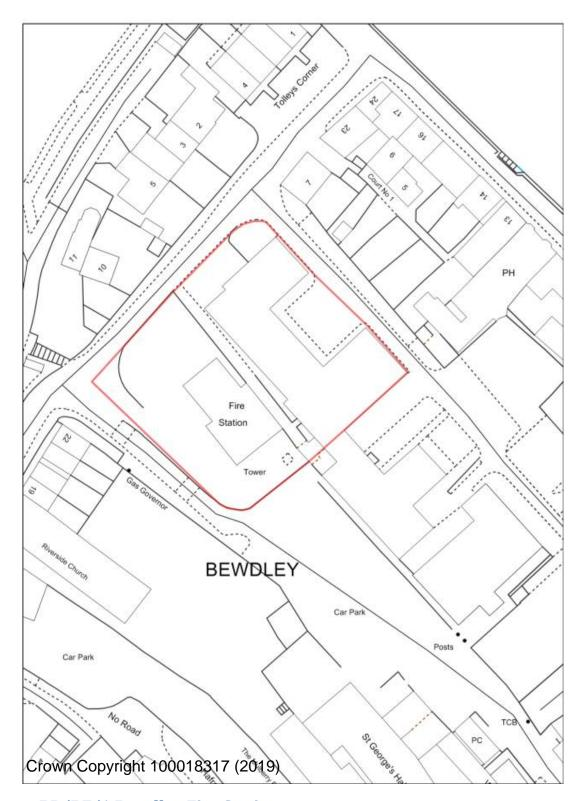


Parsons Chain MI/3

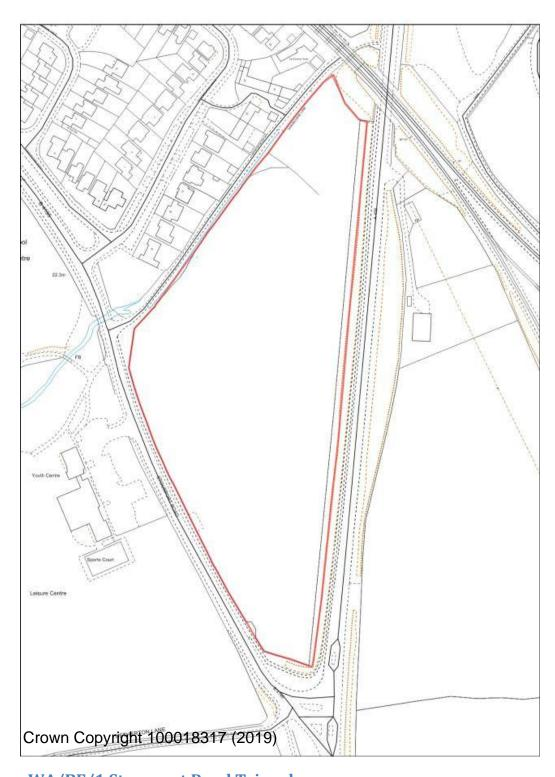


WA/BE/3 Catchem's End

Bewdley Site Allocations



BR/BE/1 Bewdley Fire Station

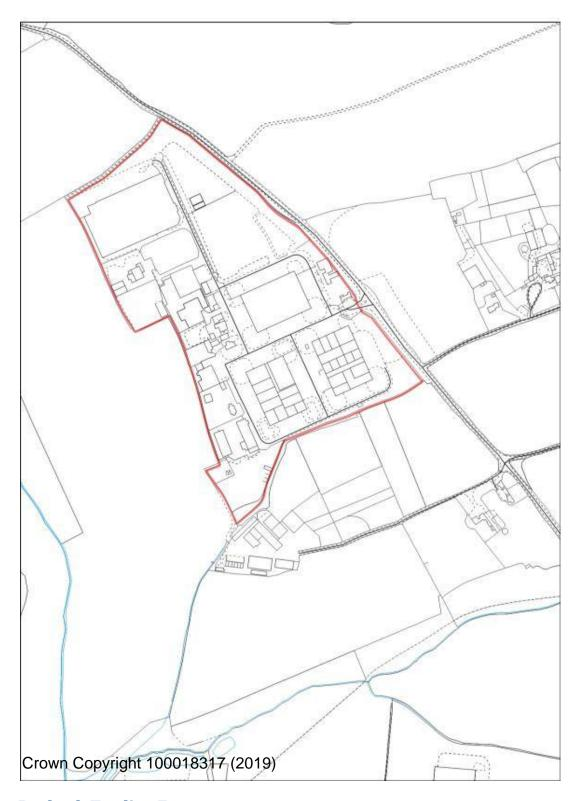


WA/BE/1 Stourport Road Triangle

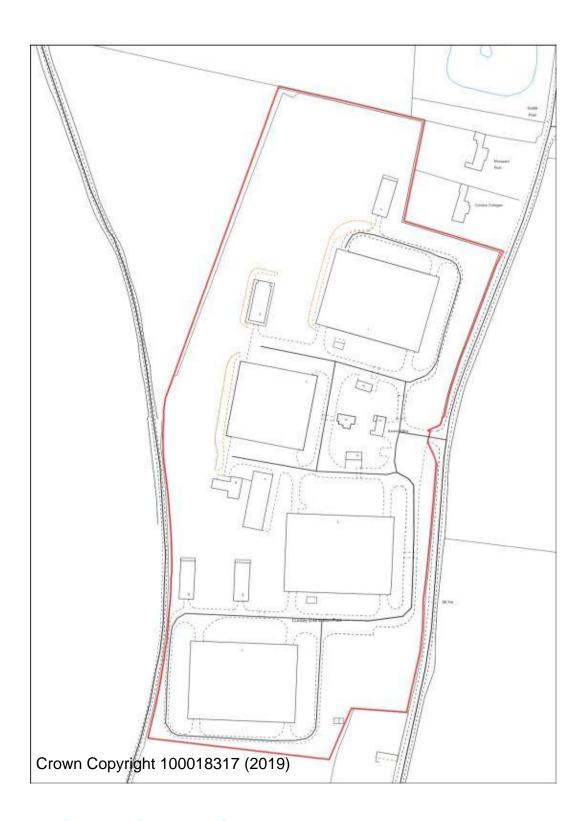


WA/BE/5 Land south of Habberley Road

Previously Developed Sites in the Green Belt

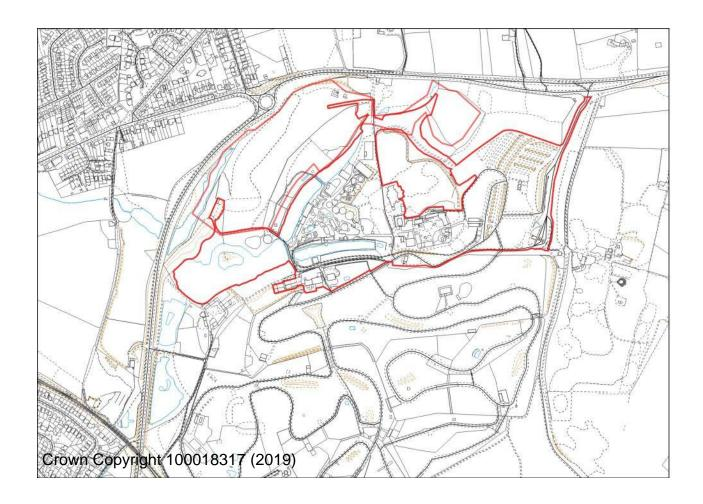


Rushock Trading Estate



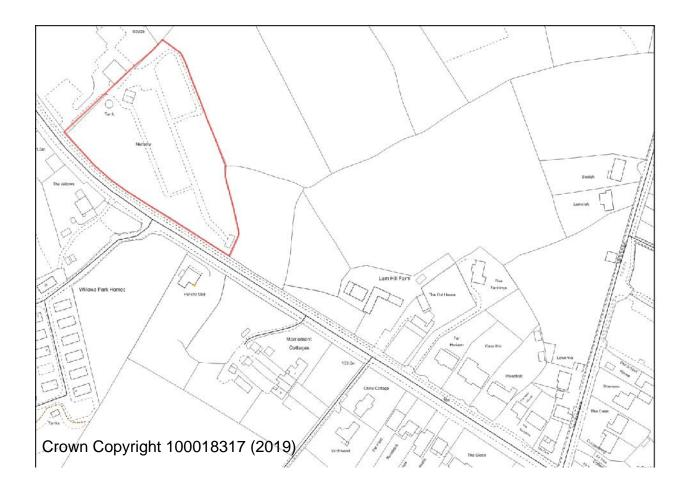
Cursley Distribution Park

APPENDIX B - CHAPTER 30 SITE PLANS - SUBMISSION VERSION (JANUARY 2020)

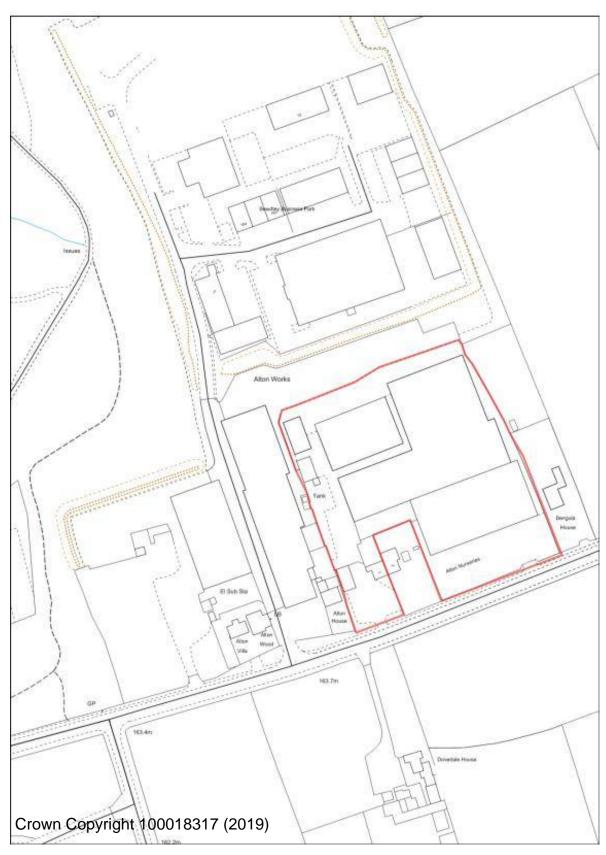


West Midlands Safari and Leisure Park

Allocations in Rural Settlements



BR/RO/2 Lem Hill Nurseries Far Forest



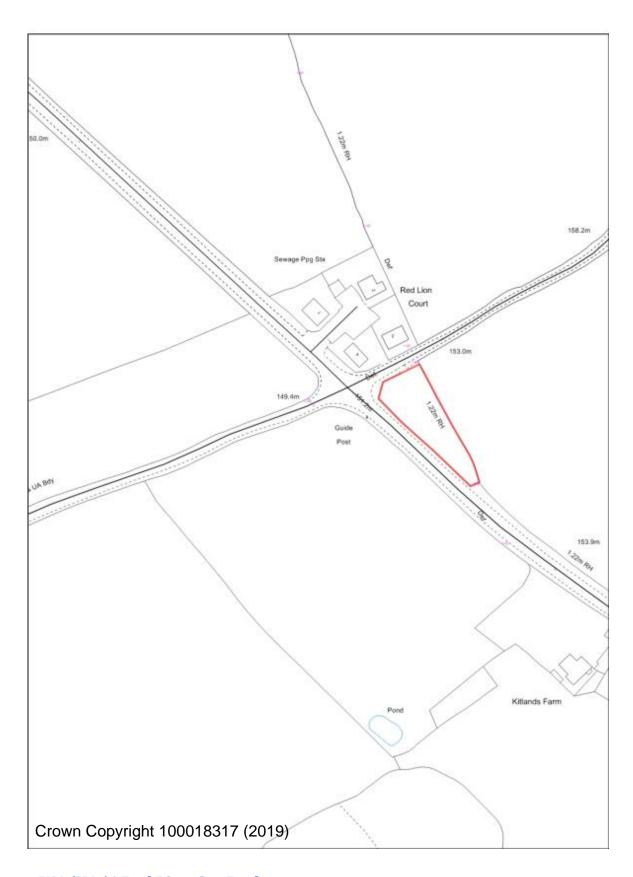
BR/RO/21 Alton Nurseries Long Bank



WA/UA/1 Bellman's Cross Shatterford

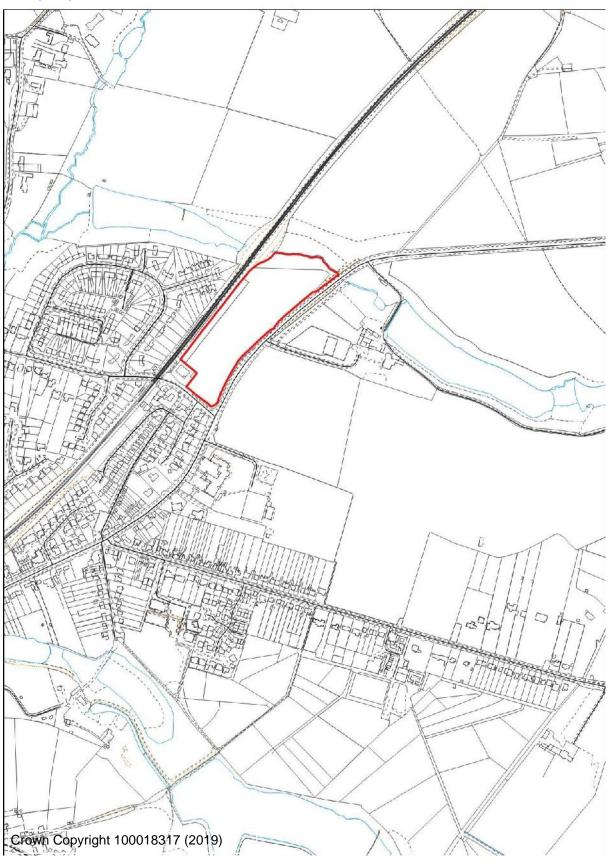


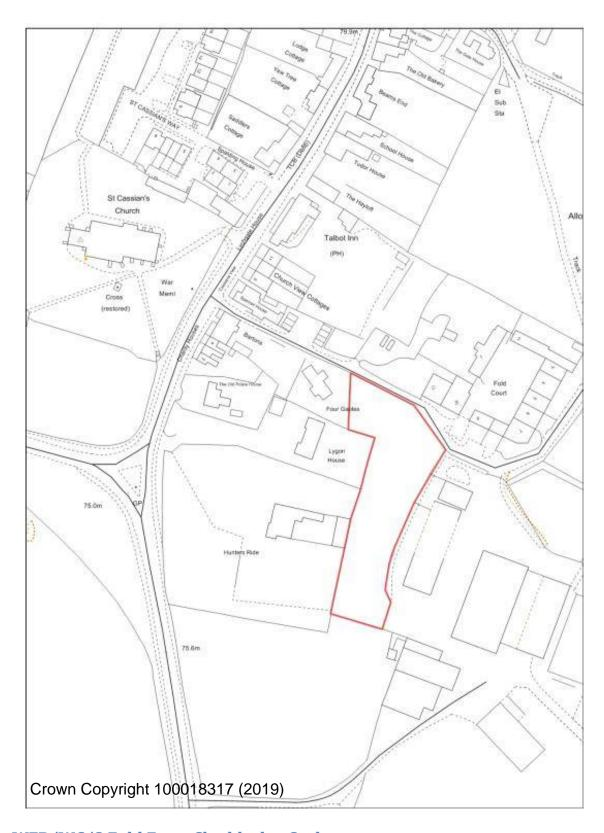
WA/UA/4 Allotments, Upper Arley



WA/UA/6 Red Lion Car Park

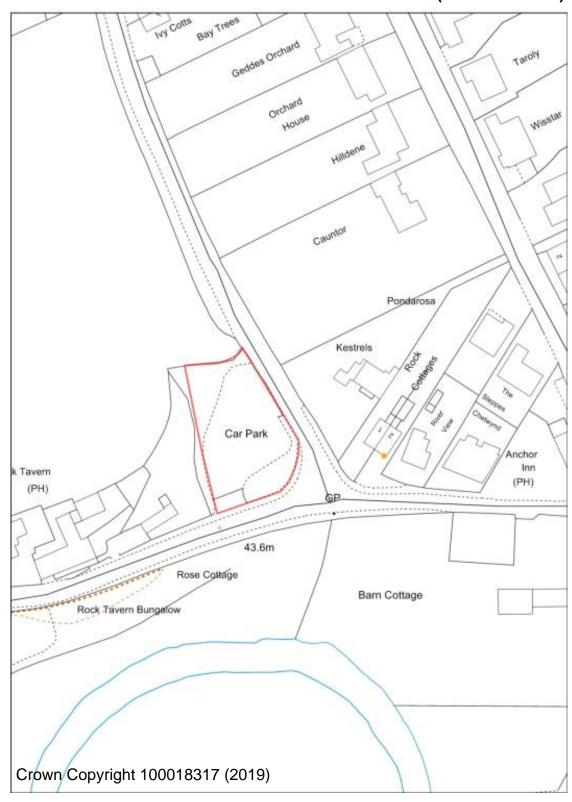
WFR/CB/3 Land off Station Drive, Blakedown



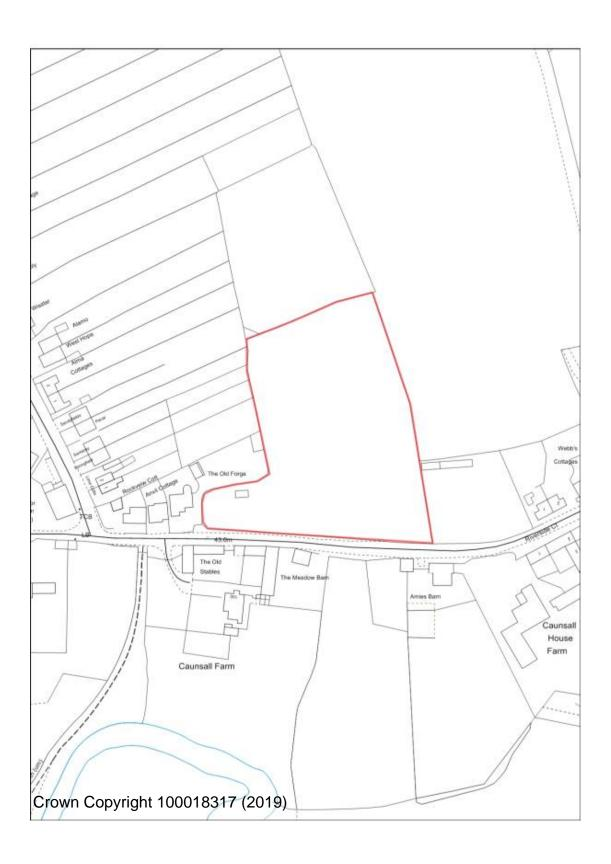


WFR/WC/8 Fold Farm Chaddesley Corbett

APPENDIX B - CHAPTER 30 SITE PLANS - SUBMISSION VERSION (JANUARY 2020)



WFR/WC/36 Rock Tavern Car Park Caunsall



WFR/WC/37 Land at Caunsall Road Caunsall



WFR/WC/22 Land at Lowe Lane Fairfield. Northern parcel highlighted in red is allocated as a Reserved Housing Site. Site shaded orange is allocated as allotments