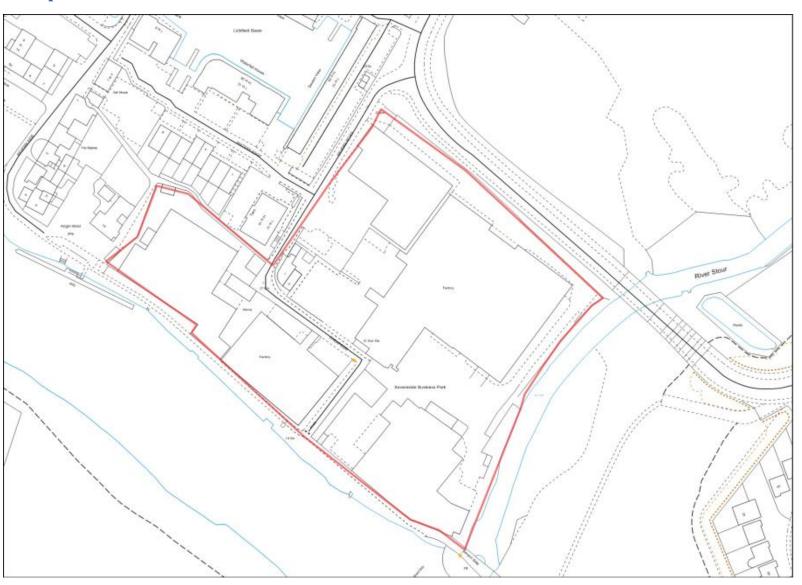
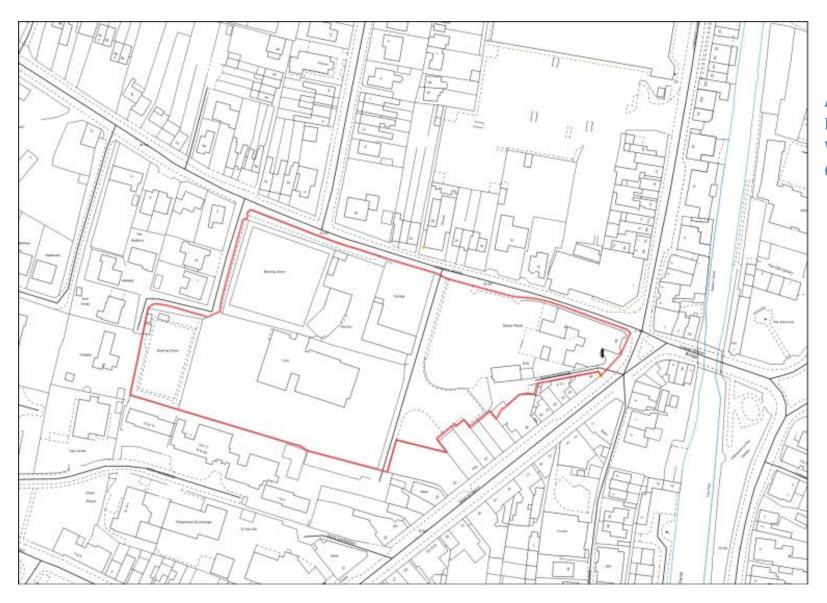
Stourport Site Allocations



AKR/2 Cheapside



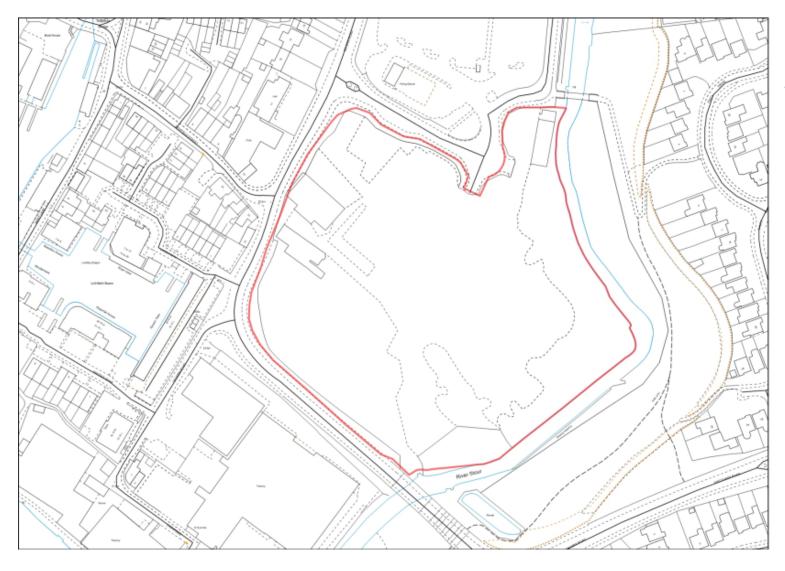
AKR/7 Swan Hotel & Working Men's Club



AKR/10 Queens Road Shops



AKR/18 Yew Tree Walk



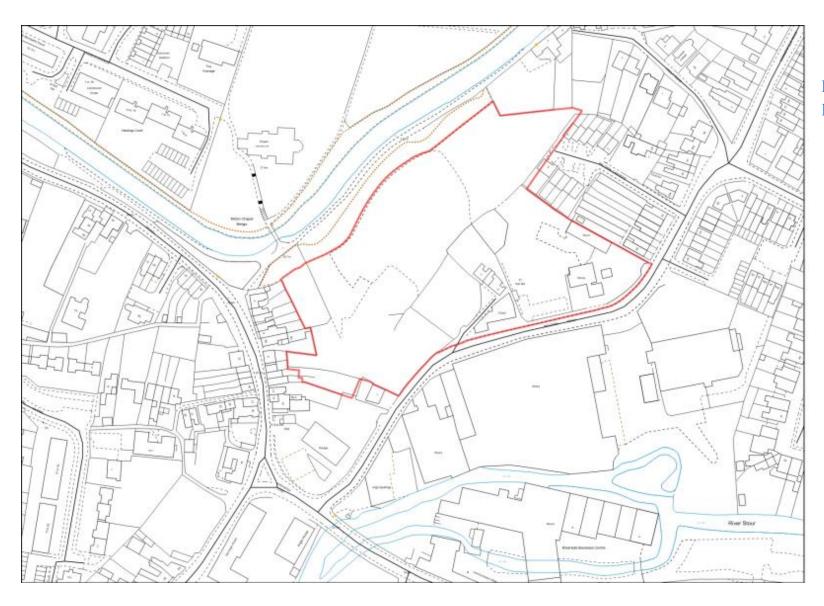
AKR/20 Former Carpets of Worth



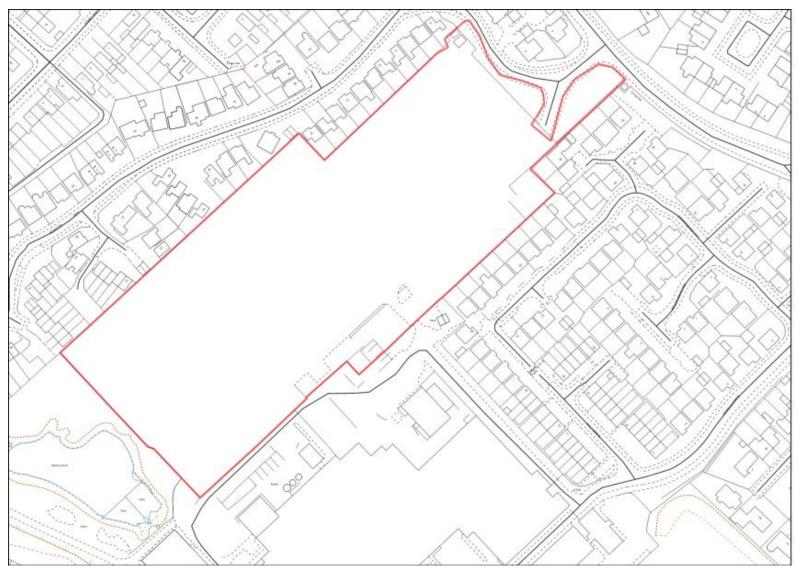
LI/11 Land west of former school site Coniston Crescent



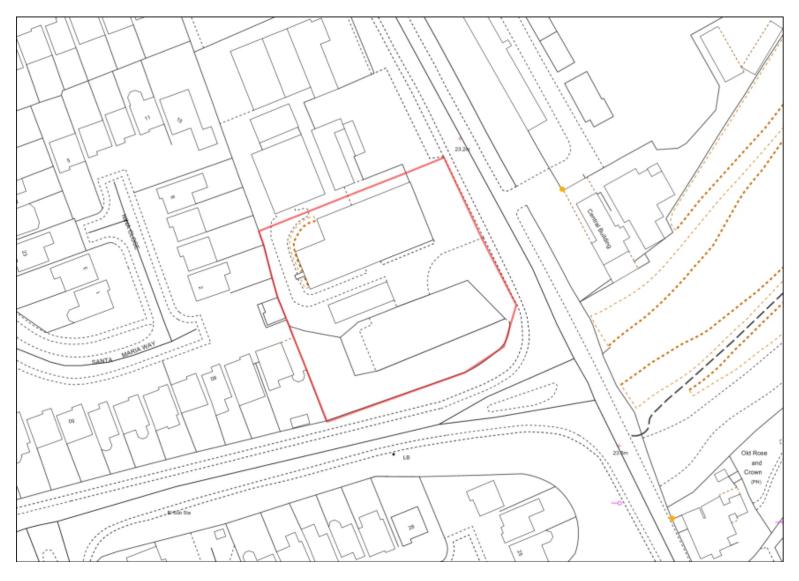
MI/1 County Buildings



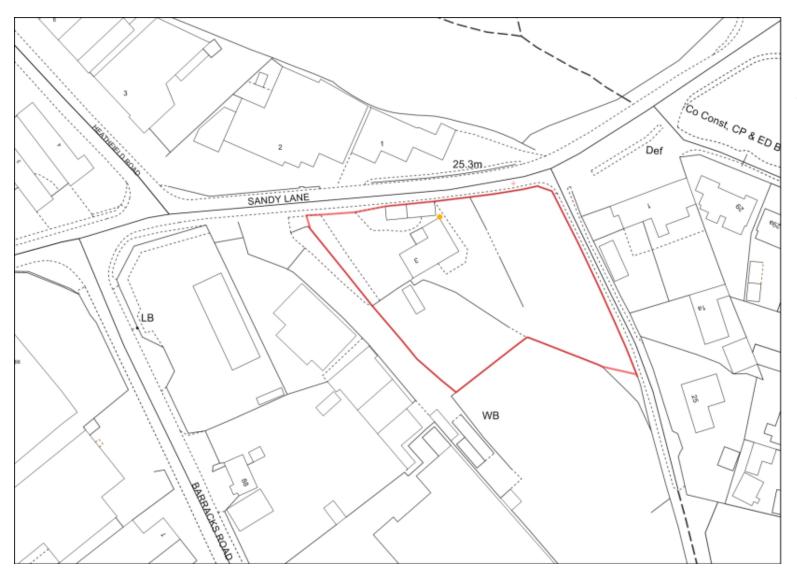
MI/5 Baldwin Road



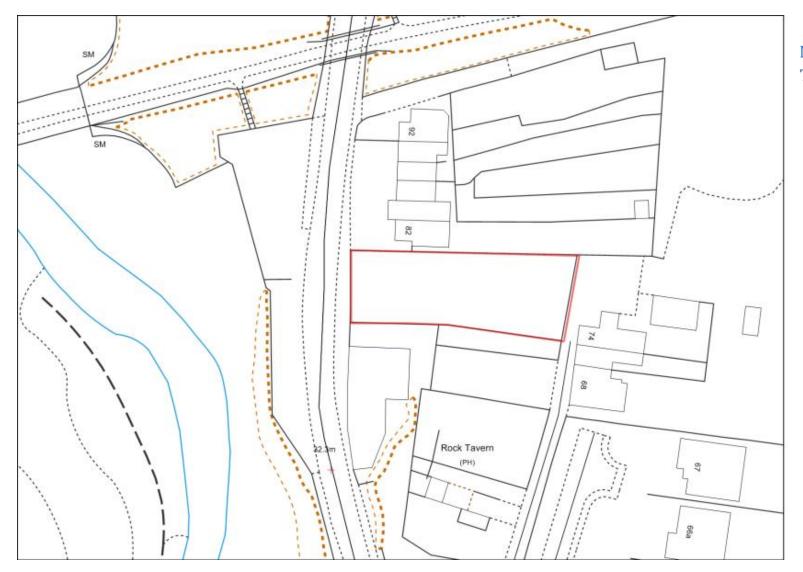
MI/6 Steatite Way



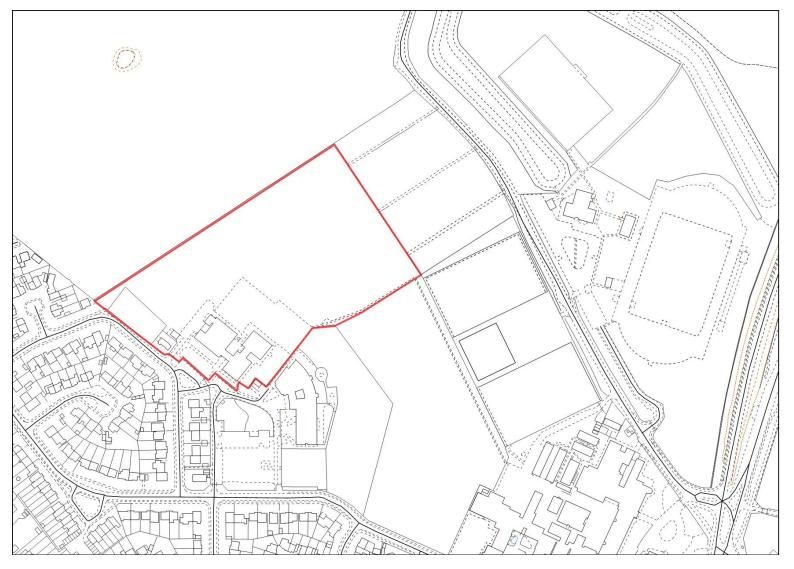
MI/7 Worcester Road Car sales (southern part)



MI/11 Land at 3
Sandy Lane Titton



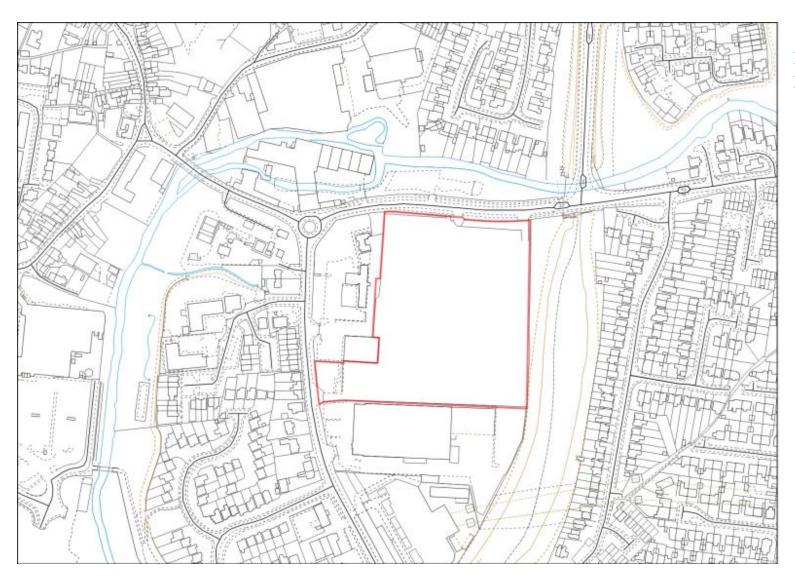
MI/24 adj. Rock Tavern Wilden Lane



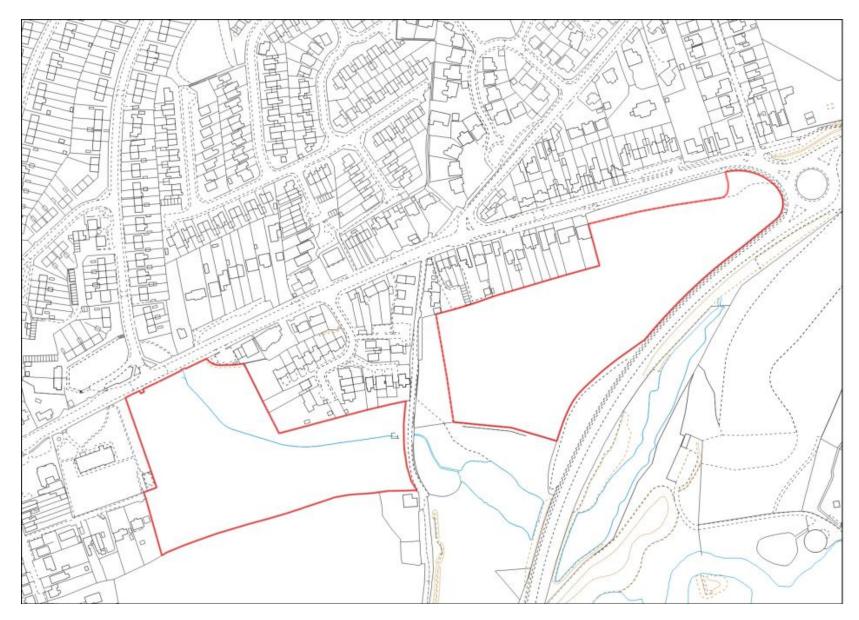
MI/38 School Site Coniston Crescent



MI/36 Firs Yard Wilden Lane

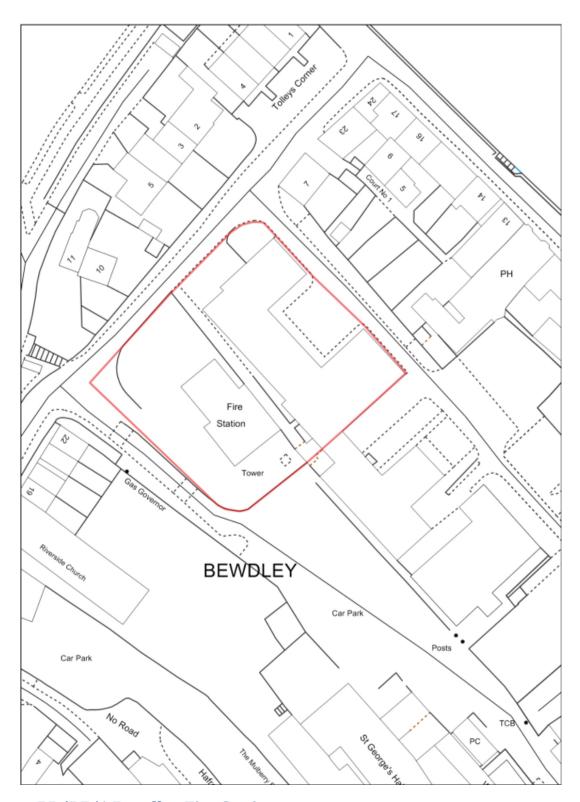


Parsons Chain MI/3

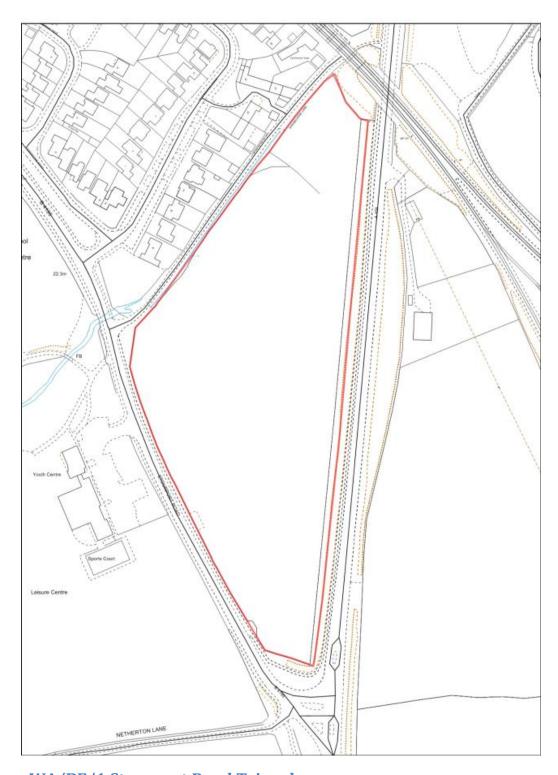


WA/BE/3 Catchem's End

Bewdley Site Allocations



BR/BE/1 Bewdley Fire Station

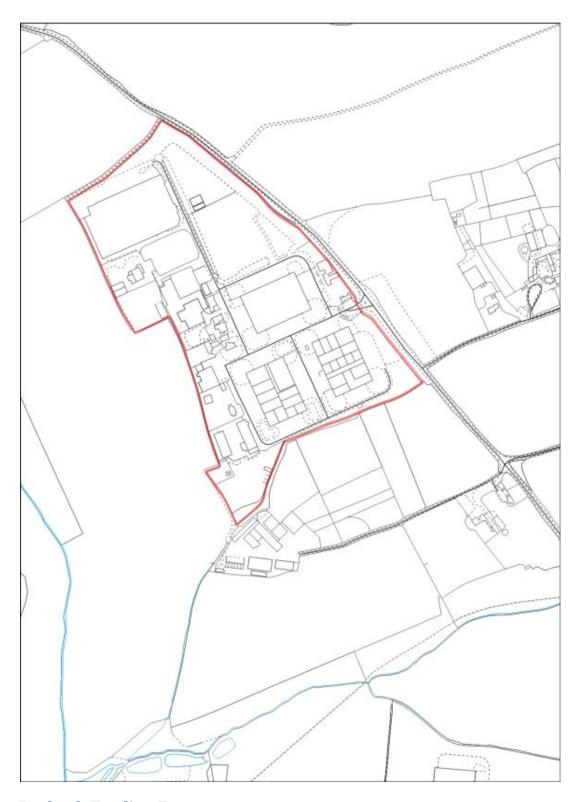


WA/BE/1 Stourport Road Triangle

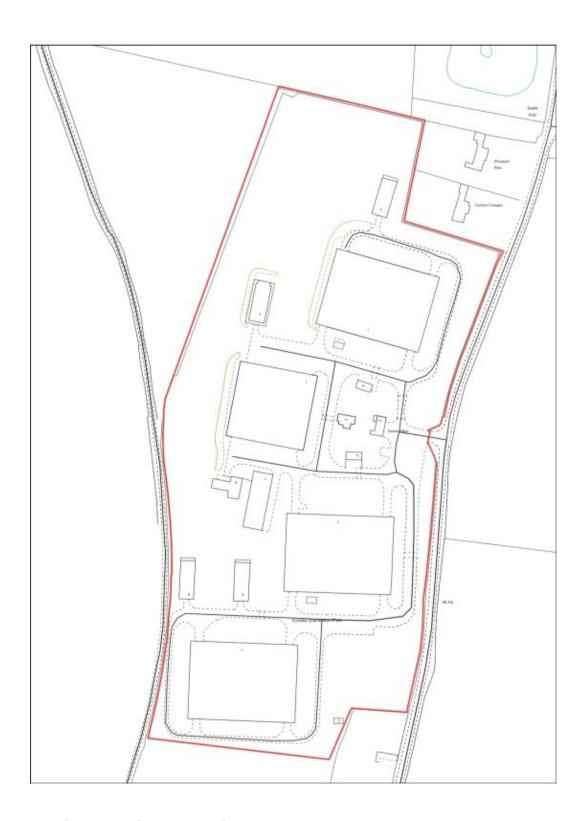


WA/BE/5 Land south of Habberley Road

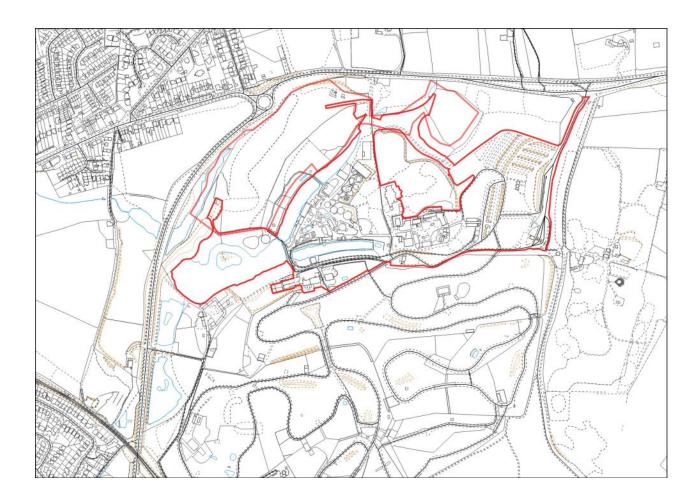
Previously Developed Sites in the Green Belt



Rushock Trading Estate



Cursley Distribution Park



West Midlands Safari and Leisure Park

Allocations in Rural Settlements



BR/RO/2 Lem Hill Nurseries Far Forest